Project Gallery



Long-term occupation of *bofedales* ecosystems by high-Andean hunter-gatherers in the Dry Puna, northern Chile

Luca Sitzia^{1,*}, Daniela Osorio², Magdalena García B.³, Jan-Christoph Otto⁴, Ximena Power⁵, Eugenia M. Gayo⁶, César Borie⁷, Matias Gallardo⁸ & Carlos Uribe⁹

- ¹ Departamento de Antropología, Universidad de Tarapacá, Arica, Chile
- ² Sociedad Chilena de Arqueología, Santiago, Chile
- ³ Departamento de Ciencias Históricas y Geográficas, Universidad de Tarapacá, Arica, Chile
- ⁴ Department of Environment and Biodiversity, University of Salzburg, Austria
- ⁵ Facultad de Ciencias Sociales (FACSO), Universidad de Tarapacá, Arica, Chile
- ⁶ Departamento de Geografia, Universidad de Chile, Santiago, Chile
- 7 Instituto de Investigaciones Arqueológicas y Museo R.P. Gustavo Le Paige, Universidad Católica del Norte, San Pedro de Atacama, Chile
- 8 Masters student, Instituto de Geografía, Pontificia Universidad Católica, Chile
- ⁹ Independent researcher, Santiago, Chile
- * Author for correspondence ≥ lsitzia@academicos.uta.cl

This project employs a geoarchaeological approach to explore human occupation of the highland wetlands (*bofedales*) and salt flats of the Dry Puna of northern Chile (>2500m above sea level) during the Holocene. Differences in the archaeological record of each ecosystem are tentatively suggested to relate to settlement patterns and the history of the landscape.

Keywords: South America, Holocene, geoarchaeology, surface survey, lithic scatters, settlement patterns

Introduction

In the south-central Andes, links between hunter-gatherers, bofedales and salt flats date back to the late Pleistocene and persist during the Holocene (12.7–3.7 ka) (e.g. Santoro & Núñez 1987; Capriles et al. 2018; Rademaker & Moore 2019). Bofedales are peat-forming wetlands restricted to elevations above 3800m above sea level (Squeo et al. 2006) that support a diverse range of biota. These Andean wetlands were vital sources of food and raw materials for both hunter-gatherers and pastoralists, and various archaeological models identify them as axes of high-altitude mobility (e.g. Santoro & Núñez 1987; Capriles & Tripcevich 2016). Yet, further research is needed to understand the role of bofedales for hunter-gatherer groups; investigations have largely focused on scattered sites on a broad geographic scale—mainly attending to caves or rock shelters—and few landscape-scale surveys around bofedales have been developed. Archaeological sites have also typically been defined with little consideration of geomorphological place formation, leading to a static view of the archaeological record, which is understood on an ethnographic scale (like a dichotomy of residential versus logistical camps) and not as a more complex, emergent phenomenon (Holdaway & Davies 2020).

Received: 25 October 2023; Revised: 31 July 2024; Accepted: 3 September 2024

Therefore, our project aims to evaluate the economic, social and cultural interactions between hunter-gatherer groups, *bofedales* and salt flats by studying four areas around the Surire Salt Flat basin (S18°50′20″; W69°02′49″) (Figure 1). To move away from a one-dimensional characterisation of environment and material culture, we adopt a geoarchaeological approach considering the interaction of multiple natural and cultural processes operating at different temporal and spatial scales (Holdaway & Davies 2020).

Methodology

The multiscalar geoarchaeological framework of the project is synthesised in Figure 2. To guarantee inclusion of a diversity of wetland areas, while taking field accessibility into account, we opted to investigate two *bofedales* (Parcohaylla and Bofedal de Surire), a seasonal lake (Caracota) and a portion of the southern border of the Salar de Surire Salt Flat basin. Two areas—Caracota and Bofedal de Surire—were geomorphologically mapped at a medium scale, and a chronostratigraphic study of the main landforms was carried out. To characterise

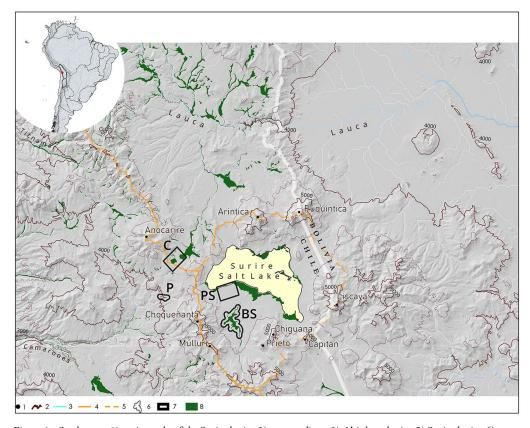


Figure 1. Study area: 1) main peaks of the Surire basin; 2) contour lines; 3) Altiplano basin; 5) Surire basin; 6) survey areas (C: Caracota, P: Parcohaylla, PS: Pampa Surire, BS: Bofedal de Surire); 7) national borders—represented here because current political borders had consequences for the distribution of pastoral archaeological sites in the twentieth century; 8) Chilean contemporary wetlands (figure by authors).

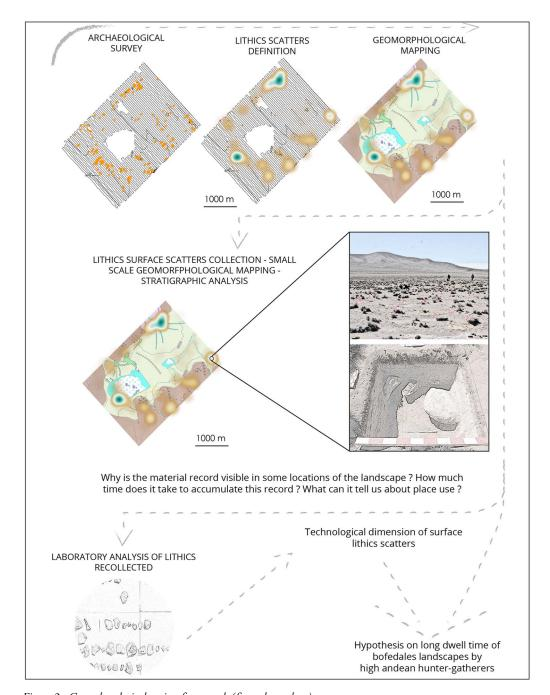


Figure 2. Geoarchaeological project framework (figure by authors).

surface archaeology and its spatial distribution, we used parallel transects spaced every 50m as survey units, and our focus was lithic artefacts. Technological characterisation focused on classification of lithic categories: cores, retouched artefacts (considering morpho-functional

assumptions), projectile points, preforms and debitage products (flakes, blades, debris). After reviewing field recording forms and photos, we clarified technological categories and relative chronologies according to regional projectile point typologies (Santoro & Nuñez 1987; Lefebvre 2004; Osorio *et al.* 2017). We also collected several surface lithic scatters in the two mapped areas to understand their behavioural dimensions, and dug test pits to expose the stratigraphy to understand place formation processes.

Preliminary results

Hunter-gatherer occupations close to and within *bofedales* and palaeo*bofedales* are attested in all the studied areas, especially in Bofedal de Surire and Caracota. Complex geomorphological




Figure 3. A) Pleistocene aeolian deposits in Caracota with flags indicating lithic material; B) extended palaeobofedal in Bofedal de Surire with palimpsests of lithic materials (C) (figure by authors).



Figure 4. Projectile points found during the study: A–F) Bofedal de Surire; G & H) Pampa Surire. A) Early Archaic; B) Late Archaic; C) Late Archaic-Formative; D) Late Pleistocene/Early Holocene; E) Late Archaic; F) Tiwanaku; G) Early Archaic/Middle Archaic; H) presence in whole sequence (figure by authors).




Figure 5. Projectile points from Caracota. A) Late Pleistocene/Early Archaic; B, C & E) Early Archaic; D) Middle Archaic; F) Middle Archaic; G & H) Late Archaic (figure by authors).

histories affect the archaeological record; trajectories dominated by accumulation and/or erosion can co-exist in the same areas. In Caracota, we observe a seasonally dry lake with a relatively low sedimentary accumulation rate and palaeo*bofedales* surfaces characterised by the active dynamics of erosion and deposition (Figure 3a). In Bofedal de Surire, lithic surface palimpsests are found above palaeo*bofedales* surfaces, alongside old Pleistocene surfaces showing long-term accumulation of artefacts (Figure 3b).

Lithic material density varies between 292 and 596/km² for the two *bofedales* and Caracota lake, while it is 10/km² along the southern border of the Surire Salt Flat. These variations could relate to cultural (e.g. recurrent occupation) and/or geomorphological factors. Lithic scatters showing different patterns in terms of density, raw materials, technology, projectile point typologies and local geomorphological histories were also identified. The formation and significance of these spatial patterns must be resolved by further field and laboratory analysis.

Projectile point typologies offer an initial chronological frame for human occupation in each area. Bofedal de Surire shows occupation by hunter-gatherer groups from the Late Pleistocene/Early Archaic until the Late Holocene (12.7ka–1 cal ka (i.e. at least the Tiwanaku period) (Figure 4). In the Caracota area, we recognised Late Pleistocene/Early Archaic, Middle Archaic and Late Archaic occupations. In Pampa Surire, we recorded Late Pleistocene/Early Archaic typologies (Figure 5), and types present in the complete chronological sequence. Overall, the materials recognised in these three areas suggest repeated occupation of places during the Holocene. Artefacts in Parcohaylla are more suggestive of occupation by agro-pastoralist communities.

Perspectives

At the regional scale, *bofedales* formation seems to have occurred gradually throughout the Holocene (Gallardo *et al.* 2024; Otto *et al.* 2024). Human occupation of *bofedales* is, therefore, also expected to differ according to local historical trajectories of landscapes. Based on preliminary field surveys, we further observe that larger *bofedales* were occupied by hunter-gatherers and agro-pastoralist societies, while smaller *bofedales* were used mainly by hunter-gatherer groups. As a preliminary hypothesis (requiring formal testing), we propose that *bofedales* size was a selection criterion for their use in managing animals in pastoralist groups.

The study of landscape formation from a geoarchaeological perspective is a fundamental step toward understanding the social dynamics different hunter-gatherer groups developed in the Andes. Topics such as land use, mobility and settlement systems, among others, cannot be addressed without understanding the geomorphological and geological history of the Dry Puna. The systematic perspective we propose should frame the archaeological record at appropriate temporal scales and allow us to build robust hypotheses and inferences about the medium to long dwell time of *bofedales* landscapes.

Funding statement

The project is founded by ANID – Chile projects Fondecyt Iniciación 11200212 and Fondecyt Postdoctorado 3210151.

References

- Capriles, J.M. & N. Tripcevich. 2016. *The archaeology of Andean pastoralism*. Albuquerque: University of New Mexico Press.
- Capriles, J.M. et al. 2018. Mobility, subsistence, and technological strategies of early Holocene hunter-gatherers in the Bolivian Altiplano.

 Quaternary International 473: 190–205. https://doi.org/10.1016/j.quaint.2017.08.070
- Gallardo, M., J.-C. Otto, E.M. Gayo & L. Sitzia. 2024. Reconstruction of glaciers in the western boundary of the Altiplano (18.5°–19°S): singularities and insights on potential drivers of past advances. *Quaternary Science Advances* 13. https://doi.org/10.1016/j.qsa.2023.100158
- HOLDAWAY, S.J. & B. DAVIES. 2020. Surface stone artifact scatters, settlement patterns, and new methods for stone artifact analysis. *Journal of Paleolithic Archaeology* 3: 612–32. https://doi.org/10.1007/s41982-019-00030-8
- Lefebvre, R. 2004. *Hakenasa. The archaeology of a* rock shelter in the Altiplano of northern Chile. Unpublished PhD dissertation, University of New Brunswick.
- OSORIO, D.J. *et al.* 2017. The Dry Puna as an ecological megapatch and the peopling of South America: technology, mobility, and the

- development of a late Pleistocene/early Holocene Andean hunter-gatherer tradition in northern Chile. *Quaternary International* 461: 41–53. https://doi.org/10.1016/j.quaint.2017.07.010
- Otto J.-C., M. Gallardo, L. Sitzia, D. Osorio & E. Gayo. 2024. Geomorphology of the Caracota Valley, western Altiplano, northern Chile. *Journal of Maps*.
 - https://doi.org/10.1080/17445647.2024. 2399948.
- RADEMAKER, K. & K. MOORE. 2019. Variation in the occupation intensity of early forager sites of the Andean puna: implications for settlement and adaptation, in A.K. Lemke (ed.) Foraging in the past: archaeological studies of hunter-gatherer diversity: 76–118. Boulder: University Press of Colorado.
- Santoro, C. & L. Núñez. 1987. Hunters of the Dry Puna and the Salt Puna in northern Chile. *Andean Past* 1: 57–109.
- SQUEO, F., B. WARNER, R. ARAVENA & D. ESPINOZA. 2006. Bofedales: high altitude peatlands of the central Andes. *Revista Chilena Historia Natural* 79: 245–55.
 - http://dx.doi.org/10.4067/S0716-078X2006000200010