SAA SOCIETY FOR AMERICAN ARCHAEOLOGY

ARTICLE

Ties that Bind: The Long Emancipation and Status Ambiguity in Early Twentieth-Century Southwestern Tanzania

Lydia Wilson Marshall¹ o and Thomas John Biginagwa²

¹Department of Sociology and Anthropology, DePauw University, Greencastle, IN, USA; and ²Department of Archaeology and Heritage, University of Dar es Salaam, Dar es Salaam, Tanzania

Corresponding author: Lydia Wilson Marshall; Email: lydiamarshall@depauw.edu

(Received 3 March 2024; revised 3 June 2024; accepted 13 June 2024)

Abstract

In the 1890s, the slave and ivory trader Rashid bin Masoud established the settlement Kikole deep in what is now southwestern Tanzania. Kikole was strategically located near Lake Nyasa, a major slaving region. Masoud's followers residing at Kikole were typically referred to as his slaves by German colonists and missionaries. Local oral histories today, however, define these followers as *askari* (soldiers or guards) or *mafundi* (technicians or specialists; in this case, in using weaponry). This article considers how recent expanded excavations at Kikole can help us better understand Masoud's followers. Differences in housing investment and material access suggest status differences among residents: any single definition of Masoud's followers may be inadequate. A broader concern addressed in this article is how we define slavery itself.

Resumen

En la década de 1890, el comerciante de esclavizados y marfil, Rashid bin Masoud, estableció el asentamiento Kikole en lo que hoy es el suroeste de Tanzania. Kikole estaba estratégicamente ubicado cerca del lago Nyasa, una región esclavista importante. Los seguidores de Masoud que residían en Kikole típicamente eran llamados sus esclavors por los colonos y misioneros alemanes. Sin embargo, las historias orales locales de hoy definen a estos seguidores como askari (soldados o guardias) o mafundi (técnicos o especialistas; en este caso en el uso de armas). Este trabajo considera cómo las excavaciones recientes expandidas en Kikole pueden ayudarnos a entender mejor a los seguidores de Masoud. Las diferencias en la inversión en viviendas y el acceso a materiales sugieren diferencias de estatus entre los residentes: cualquier definición única de los seguidores de Masoud puede ser inadecuada. Una preocupación más amplia abordada en este trabajo es cómo definimos la esclavitud en sí misma.

Keywords: slavery; emancipation; colonialism; Tanzania; Maji Maji War

Palabras clave: esclavitud; emancipación; colonialismo; Tanzania; Guerra de Maji Maji

What makes a "slave"? There has long been disagreement among historians and archaeologists about the definition of slavery, with scholars in more recent decades conceding that it is an "elastic term that can be made to fit a variety of relationships of dependency" (Lenski 2018:47; see also Cameron 2016:10). Whereas one researcher may emphasize the labor value of an enslaved individual, another might center feelings of humiliation and social dishonor, and still others may stress alienation from a home community and subsequent—in the words of Orlando Patterson (1982)—"social death" (but see Brown 2009:1241). David Graeber and David Wengrow (2021) recently argued that "freedom" is similarly multiple and varied. Given this nebulousness, it is reasonable to ask, who decides if someone is or was enslaved? And, more pointedly, can we say a person was enslaved if they or their

descendants reject such a characterization? This article grapples with such questions in an unsettled sociopolitical landscape—what is now southwestern Tanzania—in the early twentieth century, during the last decades of slavery in the region.

Rashid bin Masoud, an ivory and slave trader, established Kikole (Figure 1) there as a trading entrepot and headquarters in the late 1890s, likely in 1899 (Mapunda 2004:70). Kikole was strategically located in relative proximity to Lake Nyasa, a major origin point for enslaved captives in Eastern Africa, who typically were marched in caravans from inland areas to the coast to work on plantations or to be exported overseas. At Kikole, bin Masoud lived with hundreds—perhaps more than 1,000 followers and dependents whom he directed in trade, slaving, and elephant hunts. Although it is clear that bin Masoud took part in the slave caravan trade and that he sold captives, there is more ambiguity over how to characterize residents of his entrepot Kikole. Were they too his slaves? Historian Heike Schmidt (2010a:46-47) describes bin Masoud as deploying a "slave army" from Kikole in support of German colonizers during the Maji Maji War that began in 1905. This army reportedly numbered between 700 and 1,400, although some portion of that larger figure could have been women and children. Archaeologist Bertram Mapunda (2010:234), the first to excavate at Kikole, ascribes more varied identities to the settlement's residents, including other Arab traders and extending to "slaves, porters, supervisors and mercenaries." Historian Patrick Redmond's (1972:231) analysis is likewise unspecific on the enslaved or free status of bin Masoud's followers at Kikole, noting only that he maintained "many well-trained and -armed retainers."

Local elders today variously describe Kikole residents as bin Masoud's askari (Swahili for "soldiers") or his mafundi, the Swahili word for artisans, specialists, technicians, or craftsmen. Under slavery on the Swahili Coast, mafundi also was used as a term for a semi-independent class of enslaved urban craftspeople who sometimes lived apart from their enslavers, instead sending them periodic remittances (Glassman 1995:112). The use of the word mafundi by local elders near Kikole therefore raises questions over the social status and dependency of past residents. In oral historical interviews, we also inquired after the craft specialization of Kikole's mafundi. The invariable answer: guns. Indeed, enslaved soldiers were sometimes classed as mafundi on the nineteenth-century Swahili Coast given that they, like artisans, had a specialized set of skills that enabled a semi-independent life under slavery (Marshall 2011:77). Nonetheless, when we asked whether or not bin Masoud ever paid his fighters, Mzee Ally Hamisi Ally, who had lived both his childhood and young adulthood at Kikole, retorted with a question: Would you pay your children? The assertion underlying this question is evident: Hamisi Ally argues that the ties binding followers to bin Masoud were fundamentally familial in character rather than being coercive or rooted in the threat of violence.

This article considers the identity of residents at Kikole through a concurrent analysis of archival, oral historical, and archaeological data. The portrait that emerges from these analyses is unstable, multivalent, and contested. Interhousehold diversity in material and architectural remains especially suggests that any single social identity for bin Masoud's followers is inadequate. This dissonant heritage has much to teach us about enslavement, dependency, and identity. Through analysis of Kikole, we may begin to unravel a single definition of slavery and move toward an understanding of unfreedom as multiple, varied, and diverse in its expression at the settlement.

The Long Emancipation in Eastern Africa

Rinaldo Walcott's (2021:105) *The Long Emancipation* analyzes the gap between legislated emancipation and Black people's true freedom "yet to come." He argues that legislation to end slavery in the United States and the British Caribbean did not truly ensure formerly enslaved people's freedom; it instead held them "in captive relationship to their very recent past" (Walcott 2021:4) and in continuing subordinate labor and social positions lacking true bodily autonomy. The persistence of "a brutal outside for blackness and Black people globally" (Walcott 2021:9) signaled the continuation of what Walcott calls the Long Emancipation, through which Black people have yet to achieve actual freedom, even today. The Long Emancipation concept that Walcott developed in a North American and Caribbean context closely aligns with the protracted timeline for emancipation in Eastern Africa, in which even legal abolition was achieved piecemeal over decades.

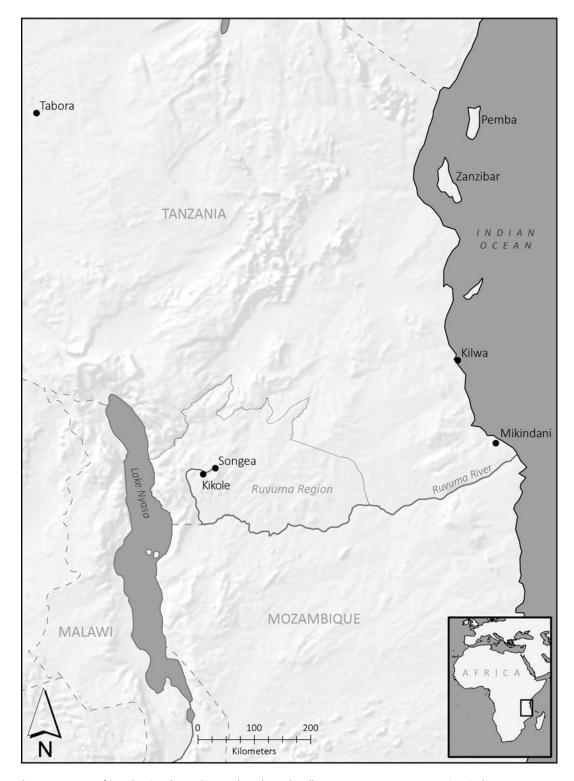


Figure 1. Eastern Africa, showing the study area. (Map by Beth Wilkerson, GIS Center, DePauw University.)

The slave trade has a time-deep history in Eastern Africa, with some Greek documents describing the export of captives from the Swahili Coast as early as 2,000 years ago (Beachey 1976:3). Through both Portuguese and Omani colonial regimes, the trade in enslaved captives continued to flourish. More captives began to be retained rather than exported overseas in the nineteenth century in order to provide labor for a nascent coastal plantation economy under the control of Omani colonists and indigenous Swahili elites (Cooper 1997:46). Those captives who were enslaved tended to come from areas farther inland, away from coastal plantations, because this reduced the risk of them attempting to abscond back to their homelands. One major origin point for captives was the Lake Nyasa region, its shores abutting present-day southwestern Tanzania, along with Malawi and northern Mozambique. English explorer, missionary, and abolitionist David Livingstone (Livingstone and Livingstone 1865:413) characterized this area as the "fountain-head" of the nineteenth-century Eastern African slave trade in his travel writing. On the shores of the lake in the 1860s, Livingstone reported the devastation that slaving had wrought: abandoned villages, roving fugitive groups, and many dead.

In the decades following Livingstone's travels, legal abolition came haltingly, piece by piece, to the region. German East Africa was established in 1891 in what we now know as mainland Tanzania following the infamous 1884 Berlin Conference, at which envoys from Europe, the United States, and the Ottoman Empire negotiated the colonial division of Africa. Even so, Omani colonialists still retained control of much of the Swahili Coast in both German East Africa and British Kenya. Under British pressure, the Omani sultan abolished slavery on Zanzibar and its sister island Pemba in 1897. In 1907, a British colonial ordinance outlawed slavery in Kenya. However, in German East Africa, slavery did not legally end until 1922, when the region was ceded to British colonial control following Germany's World War I loss (Marshall and Kiriama 2018:566). Even this legal timeline, however, fails to represent the true complexity of the region's emancipation history.

Let us consider German East Africa (that is, mainland Tanzania) specifically. At the beginning of the twentieth century, the German government estimated that 15% of the colony's population, about 400,000 individuals, were enslaved (Deutsch 2011:344). In southwestern Tanzania's Ruvuma region, where Kikole is located, there was no sustained German colonial presence at all until 1897 due to its interior location, some 600 km from the coast. After colonial contact was established, the local slave trade began to wane even without the enactment of formal legal prohibitions from the colonial government (Schmidt 2010a:40). At the same time, although a German colonial decree in 1897 had prohibited the taking of captives in war, German documents describing the Ruvuma region in the early twentieth century make clear how much slavery there persisted, even into the Maji Maji War (Schmidt 2010a:50). In 1904, children born to enslaved parents after 1905 were legally declared free in German East Africa; nonetheless, in practice, these children's social station closely resembled that of their parents. Given that they were not entitled to free upkeep from their parents' enslavers, they often were put to work to offset the cost of their own food and housing (Sunseri 1993:490). In 1901, German colonialists set up a ransoming system by which enslaved workers could purchase their freedom over time through work contracts with European planters (Sunseri 1993:481). However, workers in these schemes often emancipated themselves without official colonial sanction; they broke their contracts, ran away, and refused to work (Deutsch 2006:210; Sunseri 1993:503). Historian Jan-Georg Deutsch (2011:344) has argued that self-emancipation was a major influence in the decades before legal abolition in German East Africa: "The archival record shows that slaves, by their own initiative, brought the 'evil institution' effectively to an end"—some by frequently running away (including en masse) and others by renegotiating the terms of their dependency. Indeed, the end of slavery in Tanzania was negotiated and fought for on the ground over decades rather than being achieved in any single moment by legal decree.

In interviews with Deutsch in the mid-1990s, residents of Mikindani, on the southern Tanzanian coast, reported that abolition had happened around the turn of the twentieth century (Deutsch 2011:354). In Songea, in southwestern Tanzania, residents reported that slavery there had continued until the country won independence in 1961 (Deutsch 2011:352). Of course, neither reported date coincides with legal abolition in 1922. Deutsch (2011) interprets these discrepancies by pointing out

how enslaved people were increasingly able to self-emancipate in coastal locations such as Mikindani by ransoming themselves in the first decades of the twentieth century. He likewise suggests that the memories of his Songea interviewees have been shaped by local forced labor schemes that arose under indirect rule by German—and later, British—colonizers; in such schemes, European district officers relayed their labor demands to colonially appointed "chiefs" (or *akida*, see paragraph below) who then passed them on to local, typically marginalized people under their control. These demands disproportionately fell to ex-slaves (Deutsch 2011:352). The protracted timeline by which freedom was achieved points to an unsettled sociopolitical landscape; here, the legal timeline of abolition is simply a backdrop to a more complex reality in which the practice and definition of slavery were negotiated and contested on the ground.

Rashid bin Masoud and the Making of Kikole

Rashid bin Masoud, an ivory and slave trader, had been active in the Ruvuma region of southwestern Tanzania since the early 1870s (Schmidt 2010a:45). Ruvuma strategically abuts Lake Nyasa, a major slaving area. Though of Arab descent, bin Masoud was born in Eastern Africa, with some accounts maintaining that he originated in the inland caravan trade town Tabora (Giblin 2005:272), and others linking him to the Swahili Coast city of Kilwa, where he later had a residence (Schmidt 2010b:190). In any case, his birthplace was far afield of the large trading entrepots he established in Ruvuma—first around 1890 at Mang'ua and, less than a decade later, at Kikole. At Kikole, bin Masoud maintained an African following of heterogenous ethnic origin, including Ngoni, Ngindo, and Matumbi people, in addition to other Arabs (Mapunda 2004:66) and Yao people from further south (Mzee Ally Hamisi Ally, personal communication 2021). Bin Masoud also kept a house on the Swahili Coast in Kilwa, where several of his "slave wives" reportedly resided (Becker 2001:178). Keeping a coastal residence importantly supported his trade activities there. Back inland, German colonists appointed bin Masoud as *akida* for the Ruvuma region in 1894. The term *akida* originated with Omani colonists on the coast and was adopted by Germany in its indirect rule to denote a local official placed and backed by the colonial power structure (Becker 2004:11).

Bin Masoud's participation in the slave trade is well established by both oral historical and written colonial accounts. A German officer who visited Songea in 1897 noted that

A significant proportion of the human loot, mostly young women, has been sold to the many Arabs and Swahilis, mostly Kilwa natives, who live here... The *akida Rashid*, Mohamed bin Said, and almost all the coastal people... are said to have participated in the slave purchase [translated and quoted by Becker 2004:11; emphasis ours].

Local oral histories we collected, as well as those recorded by previous scholars (e.g., Giblin 2005:272; Mapunda 2004:65), are likewise unambiguous on the question of bin Masoud's involvement in the trade of enslaved captives. In our research, Kikole's descendants and outsiders were equally frank on this point. Although David Livingstone's description of the turbulence and devastation on Lake Nyasa's shores in the 1860s points to warfare and raiding (e.g., Livingstone and Livingstone 1865:413), there were multiple other entry points to enslavement in the region. For example, many captives were likely pawned by their families to local political leaders or wealthy relatives in exchange for food during famines, later being sold to caravans such as bin Masoud's (Mapunda 2004:65). Bin Masoud was an equally prominent player in procurement and trade of ivory, with a reported 400 elephant hunters under his command in the region in 1899 (Gissibl 2019:93). At the turn of the twentieth century, he was one of the most politically and socially powerful men residing in the Ruvuma region (Redmond 1972:231).

In 1905, bin Masoud was offered sacred water (*maji* in Swahili) by emissaries from Ngoni leader Nkosi Mputa Gama; drinking it would have bound him to the nascent anti-colonial Maji Maji uprising (Schmidt 2010a:46). However, he refused the water and instead allied himself and his followers at Kikole with German colonialists, including providing soldiers for German-led attacks (Schmidt 2010b:202). He and his men also captured and delivered anti-colonial Ngoni leaders to the

Germans for execution, including Mputa Gama in early 1906 (Schmidt 2010a:47, 49). In September 1905, Kikole twice repulsed attacks by followers of Mputa Gama in retribution for bin Masoud's alliance with German colonialists. The war ended in 1907, its conclusion hastened by a brutal famine, which the Germans orchestrated by burning grain stores and crops. In the peacetime that followed, the colonial government rewarded bin Masoud for his loyalty by granting him special permission and arms to hunt elephants (Gissibl 2019:131), turning a blind eye to complaints against him for kidnapping and assault (Schmidt 2010b:212), tolerating his continuing practice of enslavement (Becker 2021:91), and discharging a series of debts, together amounting to more than 15,000 German East African rupees (Schmidt 2010a:48)—the equivalent of about £1,000 at the time (Pallaver 2023) and approximately £100,000 or \$125,000 in 2024 currency.

Bin Masoud left Kikole sometime following the close of the Maji Maji War, although there is some discrepancy over the timing of his exodus in oral historical (e.g., Mapunda 2004:72) and archival accounts (e.g., Schmidt 2010a:48). Oral histories generally peg bin Masoud's departure to an earlier date, just a year or two following the close of the Maji Maji War, whereas some written colonial records suggest bin Masoud spent time in the Ruvuma region into the late 1910s. Whatever the case, Kikole was occupied several decades following bin Masoud's departure, persisting until the 1970s, when Tanzania's villagization policies forced residents to move to Lyangweni, a village 4 km southwest, in order to consolidate the local rural population. Several elders we interviewed had been born at Kikole, but all but a few had relocated to Lyangweni as young children, so they had limited memories of the settlement. The social memory of Kikole is, however, expressed in other ways, specifically through the persistence of Muslim practice in a minority of Lyangweni's occupants as an "island" of Islam in the "ocean" of Christianity suffusing the town and surrounding region (Mapunda 2004:66).

Archaeology at Kikole

Kikole, approximately 10 ha in size, has stayed unoccupied since its inhabitants' forced exodus in the 1970s. Nonetheless, material, architectural, and ecological indications of its prior occupation remain abundant. These include fired brick, unfired brick, and wattle-and-daub house ruins in addition to dozens of coastal trees (mango, date palm, and guava) that are not native to the region. These nonnative trees and Kikole's structural remains closely coincide spatially, (Figure 2) and we can infer the trees were originally cultivated by bin Masoud and his followers (see also Doerr 1998). Coastal trees also persist at the ruins of bin Masoud's first trading post in the area, Mang'ua. Indeed, Elzear Ebner (1987:122), a missionary historian, credited "Arabs" in the broader region around Kikole with introducing not only mango trees but also rice and sugarcane cultivation. The presence of such trees is a pattern also seen at other interior entrepots built by Arab traders in Eastern Africa (e.g., Becker 2004:13; Mapunda 2010:233–234). Although surface artifact scatters are less visible due to a bushy and dense vegetative ground cover, multiple seasons of excavation have yielded thousands of artifacts, including local pottery, imported pottery, glass, beads, and metal objects.

Bertram Mapunda pioneered the archaeological investigation of Kikole in 2002, when he conducted a reconnaissance survey of the settlement and excavated a single 1×1 m test pit inside one of the houses with wattle-and-daub surface ruins (Biginagwa and Mapunda 2018:549; Mapunda 2004). Six additional units (1×1 m, 1×2 m, and 2×2 m) were excavated in 2014, including in collapsed houses, on middens, and in yard areas (Katto 2016:39). The most extensive excavations of the site happened in 2021 during a University of Dar es Salaam (UDSM) field school, where 25 excavation units were dug to sterile soil (Figure 3). These were primarily but not exclusively 1×1 m units located inside prior structures—both collapsed earthen structures, indicated by surface mounding, and structures with standing wattle-and-daub or brick ruins. These excavations yielded local pottery (n = 2,255), imported pottery (n = 79), beads (n = 210), glass (n = 159), nails (n = 20), wire (n = 11), slag, animal bone, archaeobotanical material, and smaller amounts of a variety of miscellaneous objects, including buttons and five colonial German coins dating between 1904 and 1916 (Table 1). Field school students also participated in a larger regional surface survey of the surrounding area, in which locally made decorated pottery (n = 154) was recovered and analyzed as a comparative dataset.

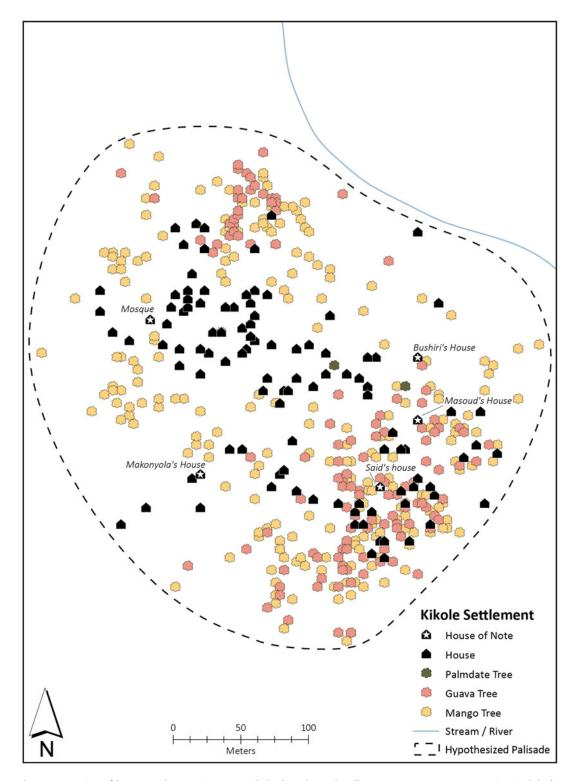


Figure 2. Location of houses and non-native trees, Kikole. (Map by Beth Wilkerson, GIS Center, DePauw University.) (Color online)

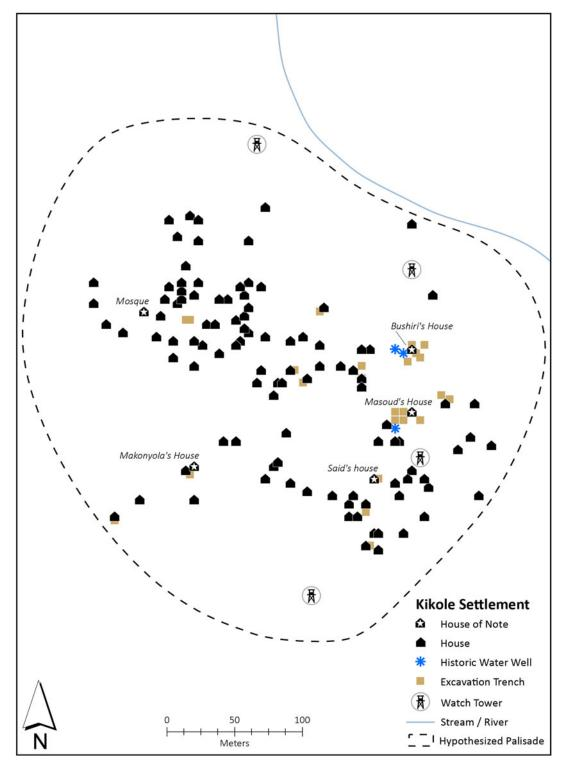


Figure 3. Location of houses, excavation trenches, water wells, and termite mound watch towers, Kikole. (Map by Beth Wilkerson, GIS Center, DePauw University.) (Color online)

Table 1. Summary of Artifact Finds Recovered at Kikole during the 2021 University of Dar es Salaam Field School.

Artifact Type		Count	Weight (g)
Local Pottery	Nondiagnostic	1,749	18,311.3
	Diagnostic	506	8,883.3
Imported Pottery	Coarse Earthenware	30	198.8
	Refined Earthenware	30	76.7
	Stoneware	8	68.7
	Porcelain	11	8.9
Glass	Container Glass	158	471.1
	Flat Glass	1	4.4
Beads		210	N/A
Selected Miscellaneous	German Colonial Coins	5	26.0
	Nails	20	256.6
	Wire	11	47.6
	Keys	2	20.9
	Buttons	3	2.4
	Tile	3	49.4
	Walking Stick (fimbo)	1	90.0
	Knives	3	93.4
	Sharpening Stone	1	405.0
	Spearpoint	1	16.9
	Bullets	2	17.0
	Bullet Casing	1	16.4
	Half-Moon Bell	1	8.0
	Shackle	1	323.0
	Iron Bars/Stakes	9	284.9
	Unidentified Iron Objects	8	319.6
	Iron Fragments	23	181.6
	-		

The 2021 field school was run jointly by Thomas J. Biginagwa and Sinyati Robinson Mark, both of the UDSM, with Lydia Wilson Marshall joining as a third volunteer instructor and supervisor for the 56 undergraduate participants; two individuals with BA degrees from UDSM, Baraka Edward and Javern Sabas, also contributed to the field school as secondary supervisors. The archaeological component of the 2021 field project was enhanced by a concurrent collection of oral histories conducted by Baraka Edward and Lydia Marshall. The most informative interviewee by far was 88-year-old Mzee Ally Hamisi Ally, who had lived at Kikole into early adulthood and therefore had a much clearer memory of the settlement than most other (younger) interviewees.

Kikole's material and architectural remains, in conjunction with local oral histories, indicate a diverse range of inhabitants, all of whom maintained a relationship of dependency with bin Masoud but also varied in the degree and nature of that dependence. Our analysis will focus on evidence of Kikole residents' negotiation of and participation in a predatory landscape, the connections of the settlement to broader economic and social networks, and the social status and identity of Kikole's inhabitants.

A Predatory Landscape

Kikole's historical involvement in the slave trade is today acknowledged by both descendants of and neighbors to the settlement. It is also well established in the historical documentary record. Our excavations additionally yielded strongly suggestive material evidence, the most striking of which is a single iron shackle with an attached spike (Figure 4), which was located in a unit placed in the yard of one of the larger brick houses, reportedly owned by Mohamed Bushiri, an Arab trader and follower of bin Masoud. Wooden "slave sticks," which attached around the neck, were a more common form of restraint for enslaved captives in Eastern Africa throughout most of the slave trade (e.g., Livingstone and Livingstone 1865:137, 378, 537, 587); the late date of Kikole's occupation may account for the use of iron constraints at the settlement, given that metals were becoming less scarce and less costly (Edward A. Alpers, personal communication 2021). Certainly, bin Masoud's later capture and delivery of anti-colonial Ngoni leaders to the Germans during the Maji Maji War points to the possibility that these shackles may have been used in contexts beyond slaving. Since bin Masoud's participation in the slave trade is not in doubt, what is more important here is that the shackles indicate forced constraint of outsiders to the settlement and the potential for violence against them.

Additional material remains demonstrate Kikole residents' contribution to and negotiation of a predatory landscape. Archaeologically recovered weaponry and ammunition include bullets (n = 2), a bullet casing (n = 1), iron knives (n = 3), and a Ngoni-style iron spearpoint (n = 1). An understanding of the world as a place rife with danger is also reflected in more diverse materials such as keys (used to secure objects or people), a sharpening stone (to care for knives), and a half-moon folded copper alloy bell (to signal the movement of people or animals). This bell also exactly resembles some bells from Kikole that were ethnographically collected and are now on display in the Maji Maji War Memorial Museum in nearby Songea, Tanzania.

If we expand our analysis to include the spatial organization and regional placement of Kikole, other indications of latent violence come into focus. Bin Masoud set up his headquarters and entrepot to enable the procurement of ivory and captives. Kikole's relative proximity to Lake Nyasa, where slaving was deeply entrenched, is no accident. The settlement also directly abuts a knoll that rises about 100 m above ground (Figure 5); this elevation could have given scouts a clear view and advance notice of any approaching foes (Mapunda 2004:64–65). Though long since decayed, a palisade reportedly ringed the settlement, at least during the Maji Maji War, and funneled those approaching from outside to two controlled entry points (Schmidt 2010b:203). Site survey also revealed the presence of four massive termite mounds near the settlement edges that oral histories suggest were adapted as watchtowers. Missionary observers actually reported that Kikole residents *built* watchtowers when anticipating attack during the Maji Maji War (Ebner 1987:141); however, our archaeological and oral historical research makes the adaptation of a natural feature—termite mounds—more likely. Kikole residents had access



Figure 4. Partial iron shackle, excavated in a yard unit outside of standing house ruins at Kikole, 2021, pictured with a 10 cm scale. (Photo by Lydia Wilson Marshall.) (Color online)

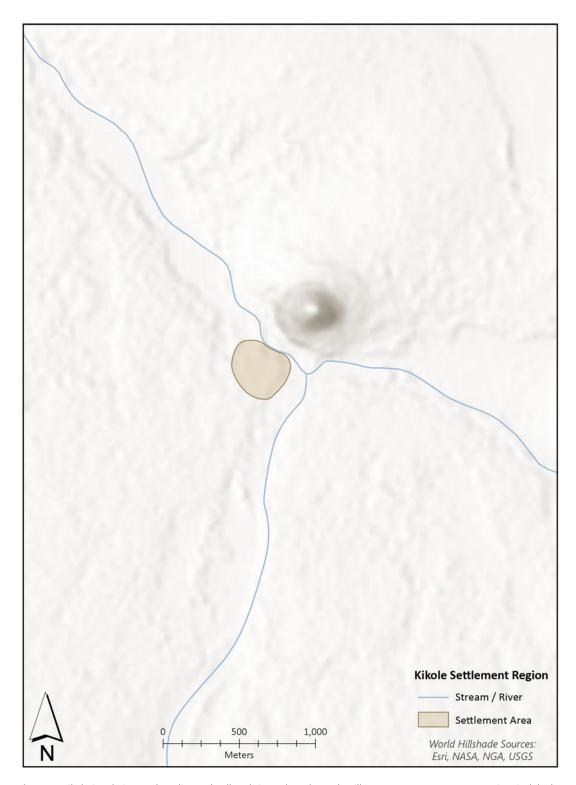


Figure 5. Kikole in relation to the adjacent knoll and rivers. (Map by Beth Wilkerson, GIS Center, DePauw University.) (Color online)

to fresh water without having to leave the protection of the palisade. The danger felt in the larger landscape is clear in their investment in multiple wells despite the very close proximity of the Mwangaza River. This investment signals Kikole residents' wariness of outsiders and fear of attack. This wariness was certainly warranted, as shown by two fierce assaults by Ngoni forces in September 1905 against Kikole during the anti-colonial Maji War. Investment in wells elsewhere in Africa has been likewise interpreted as a protective measure against slave raids (e.g., Monroe 2011:406).

However, it is important to remember that bin Masoud and his followers not only experienced a predatory landscape but also were key contributors to it. After the two attacks on Kikole, which were both repelled, bin Masoud persisted in his strong material support of German efforts to quash the anti-colonial uprising. Most notable is that Masoud's men captured the prominent Ngoni anticolonial leader, Mputa Gama, in January 1906 (Mapunda 2010:238; Schmidt 2010a:49). Mputa Gama had in fact offered bin Masoud the magic water that he refused; drinking it would have allied him with Mputa Gama and other anti-colonialists. Mputa Gama also later organized the two attacks against Kikole. He died with approximately 100 other Ngoni elders and leaders who were hanged at the regional German colonial headquarters at Songea in the spring of 1906. Existing grievances and tensions—including the Ngoni's recent arrival to the region and their own history of raiding—complicated relationships between different ethnic and linguistic groups in the area, and even among different Ngoni communities, during the Maji Maji War. It is nonetheless clear that Kikole's neighbors had cause to fear bin Masoud and his followers given their raiding, warring, and slaving activities. During our 2021 field project, one local Ngoni elder with no familial connection to the settlement declined to sit for an oral historical interview about Kikole, saying simply that bad people (watu wabaya in Swahili) had lived there.

Connections and Coherence

Certainly, bin Masoud and his retainers never sought complete cultural or social integration in the Ruvuma region; the persistence of their outsider status was buoyed by a continued adherence to the cultural norms of the Swahili Coast. Although located some 600 km inland from the Indian Ocean, Kikole is in many ways a distinctly *coastal* place, with clear indications of Swahili cultural practice. In cultivating coastal trees, in building rectilinear houses with *baraza* (verandas), in using coastal architectural materials such as large round-headed wrought iron nails, and in building a mosque, bin Masoud carefully crafted Kikole as a coastal place deep in the interior.

Date palm, mangoes, and guava are not native to the region and yet persist at Kikole to this day (Figure 6). The planting of coastal trees at Kikole aligns with colonial strategies observed elsewhere in the world to tame, control, and remake foreign landscapes (Cagnato et al. 2015; Gray and Sheikh 2021). At Kikole, the message of these trees seems clear enough: this is a coastal place. Partially standing walls of brick and wattle-and-daub make clear how ubiquitous rectilinear structures were at Kikole (Figure 7); however, we know that curvilinear houses were much more common in all of the Tanzanian interior at the turn of the twentieth century. Rectilinear houses were widely adopted in southern Tanzania only between 1910 and 1920 (McKim 1985:68–70). As German missionary influence was still nascent at the time of Kikole's founding in 1899 (notwithstanding the use of fired and unfired brick), it is reasonable to infer adherence to Swahili house style from the evidence for structure shape.

This interpretation is additionally supported by archaeological evidence for the use of heavy round-headed wrought-iron nails at some structures. These partial and complete large nails (n = 8) ranged up to 13 cm in length and 57 g in weight, with head diameters typically more than 2 cm. Such nails are clearly distinct from their smaller utilitarian counterparts, 12 of which we also recovered; some of these smaller nails did not register even 1 g in weight when weighed. In Eastern Africa, large wrought-iron nails like those recovered at Kikole strongly suggest the construction of carved wooden doors. On the coast, such "Swahili" doors incorporated larger iron nails and stakes from the Portuguese colonial period in the fifteenth century onward (Aldrick 1988:95–98, 202). The type of door indicated by the presence of these wrought-iron nails (Figure 8) suggests not only coastal cultural affiliation but also architectural investment as a claim to an *elite* coastal status; as British explorer Richard Burton



Figure 6. University of Dar es Salaam undergraduate field school students measuring the diameter of an extant mango tree to estimate its age, 2021. (Photo by Javern Sabas.) (Color online)



Figure 7. Overhead drone view of trader Bushiri's house and yard, showing its rectilinear orientation, 2021. (Photo by Thomas John Biginagwa.) (Color online)

(1856:205) explained succinctly of the coast, "The door is a valuable and venerable article in this part of the world" (quoted in Aldrick 1988:218).

Archaeological remnants and oral historical accounts also point to the existence of *baraza*, a type of exterior veranda with a bench on which elite coastal men would congregate (Croucher 2015:128–129)



Figure 8. Wooden house door, showing the decorative use of wrought-iron nails in a Swahili Coast style, Mikindani, Tanzania, 2022. (Photo by Thomas John Biginagwa.) (Color online)

at two houses in Kikole, including that of bin Masoud himself. The ruins of a mosque also still stand at Kikole, and many descendants of residents remain Muslim today. The reach of Islam beyond the Swahili Coast at the turn of the twentieth century was limited to only a few interior trade cities, such as Tabora. Muslim practice again suggests coastal influence. Bin Masoud maintained a second residence at Kilwa, on the coast, and these cultural connections demonstrate his continued adherence to coastal cultural norms even when physically in the interior. Bin Masoud, in fact, named Kikole after a coastal area of the same name near Kilwa in his efforts to remake the interior as the coast.

Trade goods at Kikole further demonstrate connections to global economic networks. In our 2021 excavations, we recovered 210 trade beads, including 16 of the famous drawn compound red-on-white variety sometimes called the rose bead, or *Cornaline d'aleppo*. Most common were drawn white glass beads (n = 81) followed by drawn blue glass beads (n = 46). Glass shards were overwhelmingly container glass; most pieces recovered were various shades of green (n = 86) or colorless, with or without an aqua tint (n = 56). Imported pottery (n = 79) was rare compared to the 2,255 local pottery pieces

collected; it comprised only slightly more than 3% of the site's total combined pottery assemblage. The imported collection, though small, is revealing of the settlement's economic integration into the broader world; it included significant amounts of refined earthenware (n = 30), predominantly whiteware, and also coarse earthenware (n = 30), including Indian redware. We recovered smaller amounts of porcelain (n = 11) and stoneware (n = 8). Decorations ranged from simple red or black slip on the coarse earthenware to hand-painted floral polychrome and cut-sponge decorations on whiteware and flow blue on the single recovered sherd of pearlware. The imported beads, glass, and ceramics recovered are primarily of European origin, and they indicate the broad reach of global trade networks, given that these objects would have come through ships docked at the coast and then snaked their way into the interior on the backs of porters, whether hired or enslaved. The glass beads in particular represent some of the most important goods that flowed through the caravan trade, along with cloth, ivory elephant tusks, and enslaved captives (Karklins 1992:56; Mann 2000:44). Their presence reminds us that Kikole residents did not just negotiate a predatory landscape; they also contributed to it.

Dependence by Degree

In considering the social status of Kikole's inhabitants, this section aims to illustrate the diversity of residents by comparing artifacts and architectural remains at three distinct structures at the site. According to the German colonial archive (and historians who have relied on that archive), bin Masoud's followers were simply his slaves. For example, based on colonialist and missionary accounts, historian Heike Schmidt (2010b:207) estimates that bin Masoud's "slave army" boasted 1,400 individuals during the Maji Maji War. However, if one listens to descendants today, their accounts of their forebearers differ. Certainly, they affirm, Kikole inhabitants were not paid by bin Masoud except in kind with food or clothes for their labor in elephant hunting (for ivory), slaving, or warfare. But, as Mzee Ally Hamisi Ally rhetorically asked us, would you pay your children? The implication of this question is clear: the bonds tying followers to bin Masoud were familial in character. They were connections borne of love rather than bondage. In the remainder of this article, we call on archaeological evidence to intervene in this debate by comparing the houses of three followers of bin Masoud to demonstrate distinction in their statuses and caution against any blanket representation of their identity. Material and architectural remains together suggest that any single depiction of bin Masoud's followers may be inadequate.

Through survey, we identified dozens of small collapsed wattle-and-daub houses at Kikole, and we excavated several. What is notable about these structures is that although we were able to identify house floors and occasional postholes, we generally found few to no artifacts in collapsed earthen structures. Although residents likely took their belongings with them when moving away, such extreme material paucity still suggests a greater level of poverty and dependence than some other structures at the settlement. Consider, for example, a larger wattle-and-daub house belonging to Makonyola, who was reportedly an askari, or soldier, but with enough importance to be remembered by elders by name to this day. At his wattle-and-daub house, we unearthed an attached veranda with a fired brick floor (Figure 9). Fired brick (a technology adapted from German colonists and missionaries) was also used to build the house identified as belonging to Rashid bin Masoud as well as nearby houses of elite traders and allies reportedly living in Kikole. Although Makonyola's house was itself earthen, the use of brick in a veranda and the presence of the veranda itself are both significant. Verandas (often with a long stone bench running along the front of the house) were typical architectural features of elite coastal Eastern African houses and were well established by the nineteenth century (Croucher 2015:128-129). Verandas were also reported at Masoud's house in oral histories and archaeologically identified at the adjacent house of an elite ally and trader, Bushiri. That Makonyola's house included greater material investment through the use of brick and, specifically, the construction of a veranda (an elite coastal housing feature) suggests he maintained a greater social status than the inhabitants of the small earthen houses that we excavated. Artifacts recovered at Makonyola's house—including 11 European glass beads, a fragment of European whiteware ceramic, two shards of glass, six nails (including one large wrought-iron nail), and a 1916 German colonial coin—all point to greater material abundance as compared to the wattle-and-daub houses at which we recovered no artifacts.



Figure 9. Brick-paved veranda at Makonyola's house, Kikole, 2021. The orientation of the bricks indicates that it is a floor rather than a fallen wall. (Photo by Javern Sabas.) (Color online)

Let us now consider the remains of a third dwelling, closer to bin Masoud's house and reportedly belonging to his friend, an Arab trader named Said. This structure generated an even larger range of materials, including 13 imported pottery sherds (both Indian and European), 10 imported European glass beads, and 20 shards of glass; these were overwhelmingly container glass, suggesting the importation of mass-produced products stored inside glass bottles. We also found two nails, 10 pieces of wire, a 1904 German colonial coin, and a coat button. Most significant of all was the head of a walking stick, or in Swahili, *fimbo* (Figure 10). A *fimbo* was not generally used only to assist in walking; instead, it was a potent symbol of a "big man," or "bwana mkubwa," identity and consequently was strongly associated with elite masculinity on the Swahili Coast. The house represented here also showed evidence of brick building material, again suggesting greater material investment in house construction.

Considering this diversity, it would be inaccurate to classify all of Kikole's inhabitants as dependent on Rashid bin Masoud in the same way. Certainly, to refer to Kikole inhabitants simply as a "slave army" is a significant oversimplification of their varying social standing and identities. But, even more, our research at Kikole calls us to question a single definition of slavery itself. Global understandings of slavery are typically rooted in Americanist historical conceptualizations of plantation agriculture and overwhelming violent domination. These depictions do not always align with well-documented slave systems elsewhere in the world (Croucher 2015), as the semi-independent but still enslaved *mafundi* on the Swahili Coast show. Indeed, they are also far from representing the diversity of enslaved people's experiences in the Americas, some of whom (like Kikole inhabitants) were armed and served as soldiers. Archaeologists of slavery and other relationships of dependence would do well to grapple with this diversity. Kikole shows us that there was more than one way of being dependent. There was also certainly more than one way of being enslaved. When we ignore this reality, we flatten enslaved people's varied lived experiences to a universal and false conception of what slavery invariably is and means.

Another axis of differentiation not so far explored in this article is that of gender. Written and oral historical accounts of Kikole's inhabitants emphasize the presence and activities of male followers.



Figure 10. A partial wooden walking stick, or *fimbo* (Swahili), excavated at Said's house, Kikole, 2021. (Photo by Lydia Wilson Marshall.) (Color online)

However, Kikole's persistence decades after bin Masoud's departure demonstrates women's participation in the reproduction and cultural reproduction of the settlement. Archaeology makes these women more visible—through, for example, the beads and pottery recovered at the site, both artifact classes being strongly gendered in local contexts. However, our investigations have done little so far to unpack the varying status differentiation of different women living at Kikole. Certainly, the patriarchal structure of Omani and Swahili societies (and Eastern Africa more generally) delimited the statuses that women could potentially reach at Kikole. However, it is equally unlikely that their statuses were internally undifferentiated.

A Long Emancipation, a Different Slavery

Walcott's (2021) The Long Emancipation convincingly demonstrates the persistence of structures and inequities that prevented African diasporan people from achieving true freedom and autonomy in the Caribbean and the United States. What Kikole offers us is a push to consider anew the definition of slavery itself. Africanists have long argued that slavery was a long-standing, dynamic, and varied practice on the continent that can inform and challenge Americanist universalizing approaches to the institution (e.g., Miers and Kopytoff 1977). In nineteenth-century Eastern Africa, Sarah Croucher (2015) built on this work in her analysis of a nineteenth-century clove plantation on Pemba, Zanzibar's sister island. Croucher complicates Americanist conceptions not just of slavery but also of plantations and capitalism. What we would like to do here is to return to the words of elderly Kikole descendants, those who variously described bin Masoud's followers as mafundi (technicians or specialists) or askari (soldiers or guards). Earlier in the article, we showed how the word mafundi was applied in the nineteenth century to a class of semi-independent enslaved artisans. The enslaved status of mafundi on the coast and their relative social and economic independence is pertinent to our discussion.

Enslaved *mafundi* generally made their own money from their work while sending remittances to their owners on a regular basis (Glassman 1991:291–292). As semi-independent skilled urban workers, they were exclusively male. Some *mafundi* even acquired female and junior male dependents—*including slaves of their own*—and attained ranked titles in an effort to establish legitimacy as coastal gentlemen (Glassman 1995:89, 92). From an Americanist perspective, one could reasonably ask, how could a slave own a slave? And, if they could, should *mafundi* be considered enslaved at all? Do we need to find a different word for this type of dependency, as has been suggested by some Americanists to us? Along the same line, can bin Masoud's *mafundi* at Kikole be considered enslaved if they also participated in slaving and the slave trade? What these questions underscore is the limits in applying a single Americanist definition of slavery globally. No, we do not need a different word for "slavery" in Eastern Africa. We need instead awareness of the flexibility of the term as well as the different patterns of dependence that may exist under slavery at any particular time and place. Building on Walcott's long

emancipation, the protracted history of abolition and emancipation in Eastern Africa prompts us to propose a concurrent pattern of *broad* emancipation, a concept that emphasizes the coeval struggle of many individuals achieving many differing degrees of freedom in the same historical moment.

In 2002, the historian James Giblin interviewed Saidi Ali, an elderly resident of Mpitimbi, Songea region, near Kikole. Ali traced his ancestors to Pangwa people, who had been enslaved and resettled by their enslavers in the area. In speaking of Rashid bin Masoud and Kikole, he related, "And their business? Slavery! Slavery! (How in text to convey the disgust [with] which the narrator spits out the words, 'Biashara yaooo!? Utumwa! Utumwa!'?) . . . Of all the evils there is none that exceeds that of this Arab" (Giblin 2005:272-273; his aside and translation). The difficult history of Kikole—of slaving and of helping to supress an anti-colonial movement in the Maji Maji War—continues to haunt relationships between Kikole descendants and other local peoples settled nearby. However, this dissonant heritage still has much to teach us about slavery, dependency, and identity. We have used archaeological evidence to analyze Masoud's followers and grapple with contradictory representations of them in oral and written histories. Instead of simply answering the question of whether Kikole residents were slaves, we have sought to use Kikole's multivalent and contested heritage to unravel the definition of slavery itself. As Walcott (2021) shows, achieving freedom was and is something achieved only by degree. In an emancipation that was not just long but also broad, what was a "slave" in nineteenth- and early twentieth-century Eastern Africa was clearly a question disputed and contested on the ground by subordinated people and those who sought to control them.

Acknowledgments. Thanks to Dr. Bertram Mapunda for his pioneering archaeological work at Kikole. We also wish to acknowledge the contributions of Sinyati Robinson Mark, Baraka Edwards, and Javern Sabas to the success of the 2021 University of Dar es Salaam field school at Kikole, in addition to the hard work of 58 undergraduate participants.

Funding Statement. Funding for this research was provided by the Directorate of Research and Publication, University of Dar es Salaam, and the Edward Myers Dolan Professorship, DePauw University.

Data Availability Statement. All data used in this study are presented in the text.

Competing Interests. The authors declare none.

References Cited

Aldrick, Judith Sophia. 1988. The Nineteenth Century Carved Doors of Mombasa and the East African Coast. Master's thesis, School of Oriental Studies, Durham University, Durham, United Kingdom.

Beachey, Raymond W. 1976. The Slave Trade of Eastern Africa: A Collection of Documents. Barnes and Noble, New York. Becker, Felicitas. 2001. A Social History of Southeast Tanzania, ca. 1890–1950. PhD dissertation, Department of History, University of Cambridge, Cambridge.

Becker, Felicitas. 2004. Traders, "Big Men" and Prophets: Political Continuity and Crisis in the Maji Maji Rebellion in Southeast Tanzania. *Journal of African History* 45(1):1–22.

Becker, Felicitas. 2021. "Looking for Life": Traces of Slavery in the Structures and Social Lives of Southern Swahili Towns. *Journal of African Diaspora Archaeology and Heritage* 10(1–2):87–109.

Biginagwa, Thomas J., and Bertram B. B. Mapunda. 2018. The Kilwa-Nyasa Caravan Route: The Long-Neglected Trading Corridor in Southern Tanzania. In *The Swahili World*, edited by Stephanie Wynne-Jones and Adria LaViolette, pp. 541–554. Routledge, New York.

Brown, Vincent. 2009. Social Death and Political Life in the Study of Slavery. American Historical Review 114(5):1231–1249. Burton, Richard F. 1856. First Footsteps in East Africa, or an Exploration of Harar. Longman, Brown, Green, and Longmans, London.

Cagnato, Clarissa, Gayle J. Fritz, and Shannon L. Dawdy. 2015. Strolling through Madame Mandeville's Garden: The Real and Imagined Landscape of Eighteenth Century New Orleans, Louisiana. *Journal of Ethnobiology* 35(2):235–261.

Cameron, Catherine M. 2016. Captives: How Stolen People Changed the World. University of Nebraska Press, Lincoln.

Cooper, Frederick. 1997. Plantation Slavery on the East Coast of Africa. Heinemann, Portsmouth, New Hampshire.

Croucher, Sarah K. 2015. Capitalism and Cloves: An Archaeology of Plantation Life on Nineteenth-Century Zanzibar. Springer, New York.

Deutsch, Jan-Georg. 2006. Emancipation without Abolition in German East Africa, c. 1884–1914. Ohio University Press, Athens. Deutsch, Jan-Georg. 2011. Memory, Oral History and the End of Slavery in Tanzania: Some Methodological Considerations. In Slavery in Africa: Archaeology and Memory, edited by Paul J. Lane and Kevin C. MacDonald, pp. 343–359. Oxford University Press, Oxford.

Doerr, Lambert. 1998. Peramiho 1898–1998: In the Service of the Missionary Church. Vol. 1. Benedictine Publications, Peramiho-Ndanda, Tanzania.

Ebner, Elzear. 1987. The History of the Wangoni. Benedictine Publications, Peramiho-Ndanda, Tanzania.

Giblin, James. 2005. The Slave Trade, the Hegemony of Paternalism, and Their Place in the National History of Tanzania. In *Slave Routes and Oral Tradition in Southeastern Africa*, edited by Benigna Zimba, Edward Alpers, and Allen Isaacman, pp. 253–278. Filsom Entertainment, Maputo, Mozambique.

Gissibl, Bernhard. 2019. The Nature of German Imperialism: Conservation and the Politics of Wildlife in Colonial East Africa. Berghahn Books, New York.

Glassman, Jonathon. 1991. The Bondsman's New Clothes: The Contradictory Consciousness of Slave Resistance on the Swahili Coast. *Journal of African History* 32(2):277–312.

Glassman, Jonathon. 1995. Feasts and Riot: Revelry, Rebellion, and Popular Consciousness on the Swahili Coast, 1856–1888. Heinemann, Portsmouth, New Hampshire.

Graeber, David, and David Wengrow. 2021. The Dawn of Everything: A New History of Humanity. Farrar, Straus and Giroux, New York.

Gray, Ros, and Shela Sheikh. 2021. The Coloniality of Planting: Legacies of Racism and Slavery in the Practice of Botany. Architectural Review, January 27. https://www.architectural-review.com/essays/the-coloniality-of-planting, accessed June 3, 2024

Karklins, Karlis. 1992. Identifying Beads Used in the 19th-Century Central East Africa Trade. Beads 4:49-59.

Katto, Philbert. 2016. Coast-Interior Connectivity during the Nineteenth Century: Archaeological Evidence of the Caravan Trade from Southern Tanzania. Master's thesis, Department of Archaeology and Heritage Management, University of Dar es Salaam, Dar es Salaam, Tanzania.

Lenski, Noel. 2018. Framing the Question: What Is a Slave Society? In What Is a Slave Society? The Practice of Slavery in Global Perspective, edited by Noel Lenski and Catherine M. Cameron, pp. 15–57. Cambridge University Press, Cambridge.

Livingstone, David, and Charles Livingstone. 1865. Narrative of an Expedition to the Zambesi and Its Tributaries; and of the Discovery of the Lakes Shirwa and Nyassa, 1858–1864. John Murray, London.

Mann, Rhodia. 2000. The History of Beads in East Africa. Kenya Past and Present 31(1):36-47.

Mapunda, Bertram B. B. 2004. East African Slave Trade: Unravelling Post-Abolition Slave Coverts in the Interior of Southern Tanzania. *Utafiti* 5(1):61–76.

Mapunda, Bertram B. B. 2010. Reexamining the Maji Maji War in Ungoni with a Blend of Archaeology and Oral History. In *Maji Maji: Lifting the Fog of War*, edited by James Giblin and Jamie Monson, pp. 221–238. Brill, Leiden, Netherlands.

Marshall, Lydia Wilson. 2011. Fugitive Slaves and Community Creation in 19th-Century Kenya: An Archaeological and Historical Investigation of Watoro Villages. PhD dissertation, Department of Anthropology, University of Virginia, Charlottesville.

Marshall, Lydia Wilson, and Herman Kiriama. 2018. The Legacy of Slavery on the Swahili Coast. In *The Swahili World*, edited by Stephanie Wynne-Jones and Adria LaViolette, pp. 566–576. Routledge, New York.

McKim, Wayne. 1985. House Types in Tanzania: A Century of Change. Journal of Cultural Geography 6(1):51-77.

Miers, Suzanne, and Igor Kopytoff (editors). 1977. Slavery in Africa: Historical and Anthropological Perspectives. University of Wisconsin Press, Madison.

Monroe, J. Cameron. 2011. Urbanism on West Africa's Slave Coast: Archaeology Sheds New Light on Cities in the Era of the Atlantic Slave Trade. *American Scientist* 99(5):400–409.

Pallaver, Karin. 2023. From German East African Rupees to British East African Shillings in Tanganyika: The King and the Kaiser Side by Side. African Studies Review 66(3):637–655.

Patterson, Orlando. 1982. Slavery and Social Death: A Comparative Study. Harvard University Press, Cambridge, Massachusetts. Redmond, Patrick M. 1972. A Political History of the Songea Ngoni from the Mid-Nineteenth Century to the Rise of the Tanganyika African National Union. PhD dissertation, School of Oriental and African Studies, University of London, London.

Schmidt, Heike. 2010a. (Re)Negotiating Marginality: The Maji Maji War and Its Aftermath in Southwestern Tanzania, ca. 1905–1916. International Journal of African Historical Studies 43(1):27–62.

Schmidt, Heike. 2010b. "Deadly Silence Predominates in This District": The Maji Maji War and Its Aftermath in Ungoni. In Maji Maji: Lifting the Fog of War, edited by James Giblin and Jamie Monson, pp. 183–219. Brill, Leiden, Netherlands.

Sunseri, Thaddeus. 1993. Slave Ransoming in German East Africa, 1885–1922. *International Journal of African Historical Studies* 26(3):481–511.

Walcott, Rinaldo. 2021. The Long Emancipation: Moving toward Black Freedom. Duke University Press, Durham, North Carolina.