"CROPPING THE MARGINS": NEW EVIDENCE FOR URBAN AGRICULTURE AT MID-3RD MILLENNIUM B.C.E. TELL BRAK, SYRIA

By CHARLOTTE DIFFEY, GEOFF EMBERLING, AMY BOGAARD AND MICHAEL CHARLES

The excavation of a large administrative building at the city of Tell Brak in northern Syria saw the recovery of a considerable quantity of charred cereals dated to the mid-third millennium B.C.E. This remarkable discovery provides a rare snapshot into the nature of agriculture in Upper Mesopotamia during the Early Bronze Age. The material has been studied using a combination of primary archaeobotanical analysis, crop stable isotope determinations, and functional weed ecology to deliver new insights into cultivation strategies at Tell Brak as well as to contribute to the wider debate regarding trade and crop importation in this region. Specific crop regime choices also reveal how the farmers of Tell Brak were able to reduce the overall risk of crop failure by careful water management, a vitally important factor in this semi-arid region, with potential implications for the analysis of other large-scale urban agro-economies in the Middle East and beyond.

Introduction

At the site of Tell Brak, the excavation of the Area TC Oval, a large burnt building dated to the midthird millennium B.C.E., saw the recovery of large quantities of well-preserved charred macrobotanical remains (Emberling and McDonald 2003). The analysis of this material has allowed an in-depth examination of agricultural production and crop management at the site during the Early Bronze Age. Previous discussions of Upper Mesopotamian agriculture during this period have highlighted the importance of water management due to the semi-arid nature of the environment in this region today (e.g., McCorriston and Weisberg 2002; Riehl *et al.* 2014). To this end, farmers would have been heavily reliant on winter rains, with even minor climatic fluctuations being potentially devastating for the harvest (Riehl 2009). This paper combines crop stable isotope analysis and functional weed ecology to assess crop growing conditions, as represented by plant remains recovered from the TC Oval building. It also assesses how specific regime choices made by farmers ultimately reduced the overall risk of crop failure at Tell Brak, as well as the role of the city as a centre for mobilisation of staples during the mid-third millennium B.C.E.

Tell Brak

Location and Topography

The site of Tell Brak is situated within northern Mesopotamia, an area that includes modern southeastern Turkey, northeastern Syria and northern Iraq (Fig. 1). The region is separated geographically from southern Mesopotamia by the abuttal of the southern alluvial plains to the Jezira limestone plateau (Lloyd 1984) and is bounded on the east and west by the Tigris and Euphrates rivers (Oates *et al.* 2001). The site itself is located *c.* 40 km northeast of the modern city of Hasakah on the Upper Khabur plain (Fig. 2) at an altitude of 357 m asl on a large expanse of flat, rolling landscape ideally suited for rain-fed agriculture (Weiss 1986; Wilkinson *et al.* 2014). The area immediately around the site is bordered to the south and east by the Wadis Radd and Jaghjagh, respectively. Today these water courses are quite small, and farmers must rely on diesel-powered irrigation systems to provide enough water for crop growth (Charles *et al.* 2010). During the Bronze Age, however, these wadis must have been extremely important, as can be seen from the number of tell sites (e.g., Tell Barri and ancient Nisibis) constructed on their banks, and control of these water sources would have been vital (Oates 1990; Wilkinson 2001; Ur 2010).

Iraq LXXXV (2024)

© The Author(s), 2024. Published by Cambridge University Press on behalf of The British Institute for the Study of Iraq. This is an Open Access article, distributed under the terms of the Creative Commons Attribution licence (https://creativecommons.org/licenses/by/4.0/), which permits unrestricted re-use, distribution, and reproduction in any medium, provided the original work is properly cited.

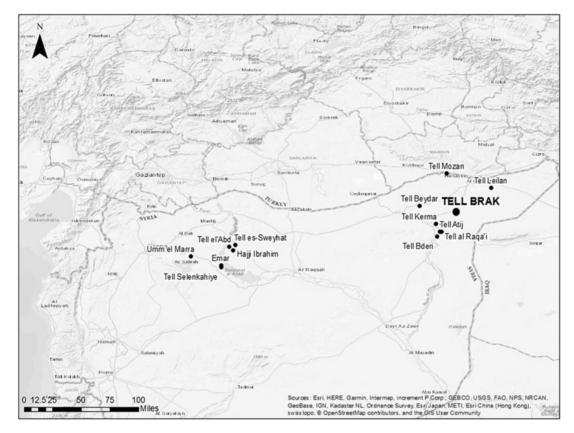


Fig. 1. Map showing the location of Tell Brak and other northern Mesopotamian sites with archaeobotanical remains mentioned in this paper

Climate

The current climate of this region is typically continental with hot, dry summers and cool winters (BSh semi-arid steppe, Koppen-Geiger classification). Average daily temperatures range from $c. 25-35^{\circ}$ C in July and August but can increase to highs of around 44°C.¹ Winter temperatures can drop to below freezing but tend to average around 5–6°C. In terms of rainfall, Tell Brak is located in a marginal area for rain-fed agriculture, lying between the 250–300 mm annual rainfall isohyets (Charles *et al.* 2010). This level of annual rainfall can easily support the cultivation of barley, but it is less suitable for the cultivation of wheat, especially if there are sporadic droughts (Hole and Zaitchik 2007). Modern rainfall levels in general have tended to average 363 mm/year (Hijmans *et al.* 2005), but inter-annual rainfall variability has meant that in some years the precipitation levels do not reach the amount needed to support rain-fed farming. During the last 15 years in particular, this region has become much drier, with recorded rainfall levels in Hasakah barely topping 100 mm/year.

Past climate reconstructions for Tell Brak and northern Mesopotamia have been hampered by the lack of local climate proxy records in the form of pollen cores. Late Chalcolithic and Early Bronze Age local proxy data from archaeobotanical macro-remains (e.g., Miller 1997; McCorriston and Weisberg 2002; Deckers and Pessin 2010) and stable isotope analysis of crops (e.g., Riehl 2009; Styring *et al.* 2017) have shown that precipitation levels in the region, after dipping during the 5.2kya B.P. event, did recover slightly but that general conditions remained fairly dry. Using speleothem δ^{18} O values from Soreq Cave in Israel (Bar-Matthews and Ayalon 2011) and the

¹ Modern climate data from https://www.worldweatheronline.com/.

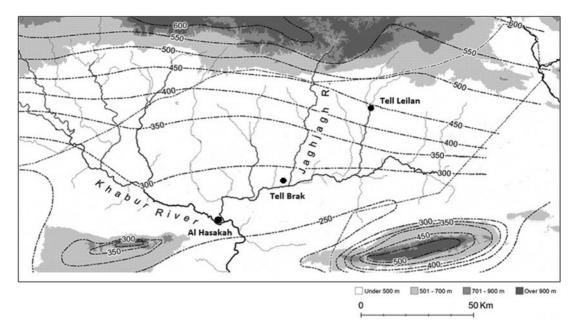


Fig. 2. Map showing the Upper Khabur Basin (based on Menze and Ur 2012)

present-day calibration relationship between these values and rainfall has led to the estimation that rainfall was, on average, 300–320 mm/year during the period 2900–2300 B.C.E. (Styring *et al.* 2017). This would place mid-third millennium B.C.E. Tell Brak right on the edge of the 'zone of uncertainty' (Wilkinson *et al.* 2014), an area of land located between the 200–300 rainfall isohyets where cereal cultivation is thought to be much riskier. This estimate suggests that Tell Brak farmers were heavily reliant on the winter rains for cereal cultivation and that any short periods of drought would have been devastating (Riehl 2009; Lawrence *et al.* 2021). The location of Tell Brak between the Wadis Jaghjagh and Radd, however, may have mitigated this source of water stress to a certain extent, as they would have allowed Bronze Age farmers to access better-watered soils in certain areas of the urban hinterland (Riehl 2012; Wilkinson *et al.* 2014).

Vegetation and Soils

The present-day vegetation of northern Mesopotamia is primarily steppic, bordered by forests to the north in Turkey and desert and alluvial plains to the south in Iraq. Tell Brak itself is located in the 'Moist Steppe' vegetation zone (although 'Dry Steppe' could also be applicable in the south of the region due to the low average rainfall) and is dominated by grass steppe and land predominantly under cultivation. Trees and woodland are mainly absent, although there are small pockets of *Pistacia – Amygdalus* forest located near the rivers and wadis (Guest 1966). Zohary (1950) has said that steppic environments consist of open plant communities that are limited primarily by climatic conditions and lack of rainfall. Certainly the local environs of Tell Brak are fairly bare in the dry summer months but are covered with diverse grassland species such as Artemisia herba-alba Asso. and Poa bolbosa L. after the arrival of the winter rains (Zohary 1973). Past vegetation reconstructions of this region have indicated the presence of extensive Quercus woodland (Bottema and Cappers 2000), but during the Late Chalcolithic and Early Bronze Age increasing aridity and human activity in the area led to reduction in woodland and an expansion of grass/shrub steppe (Deckers 2011). In terms of soils suitable for arable agriculture, Tell Brak is located in an area of flat land with reasonably fertile calcic xerosols (Wilkinson 2003). Furthermore, alluvial soils located on the banks of the nearby wadis would have been enriched with nutrients and potentially provided prime arable land (French 2003). Today, the soils around the site have been affected by erosion and leaching caused by continuous farming activity, leading to a reduction in fertility from that of the Bronze Age (Charles et al. 2010).

Historical Background

The earliest excavated occupation at Tell Brak is dated to the Ubaid period (c. fifth millennium B.C.E.), although the recovery of Halafian ceramics and Pre-Pottery Neolithic B chipped stone from these levels may indicate settlement in the area as early as the eighth millennium B.C.E. (Oates et al. 2001). The site continued to grow into a complex settlement throughout the Late Chalcolithic (4000–3200 B.C.E.), covering an area of c. 100–130 hectares at its peak, with an estimated population of around 20,000 inhabitants (Emberling 2002; Hald 2008; Oates and Oates 1993; Ur et al. 2011). At the end of the fourth millennium B.C.E. (c. 3200 B.C.E.), a period of aridity (Bar-Matthews et al. 2003; Riehl et al. 2014) saw the abandonment of many Uruk colony sites in northern Mesopotamia (Lawrence et al. 2021). Several urban sites, including Tell Brak, are thought to have declined in size (Wilkinson 2000; Ur et al. 2011) as city dwellers moved away to more sustainable rural communities (Ur 2010). Archaeobotanical evidence from this period at Tell Brak, however, shows a greater reliance on cereals such as einkorn, which have greater water requirements, indicating that the remaining urban community was able to adapt to fluctuating climatic conditions (Charles et al. 2010; Lawrence et al. 2021). Certainly, by the first half of the third millennium B.C.E., improving conditions saw a surge in re-urbanization in northern Mesopotamia (Matthews 2004) and by c. 2600 B.C.E. the occupied area at Tell Brak (Fig. 3) had reached 65-70 hectares (Emberling et al. 1999). Moreover, during this period, documentary evidence recovered from the site of Ebla, in northwest Syria, identified Tell Brak as 'Nagar', the most important settlement in the area (Oates and Oates 2001).

Area TC

Excavation began at Tell Brak in the 1930s under the direction of Max Mallowan, focusing primarily on deposits from the later third millennium B.C.E. Work was resumed in 1976 by David and Joan Oates and continued by a series of field directors from 2003–2011, including Roger Matthews, Geoff Emberling and Helen McDonald, and Augusta McMahon. These studies focused on a range of periods, including the earlier fifth and fourth millennium B.C.E. levels (e.g., Matthews 2004; McMahon and Oates 2007; Oates *et al.* 2007), the third millennium B.C.E. (e.g., Oates *et al.* 2001) and intensive survey of the urban landscape (Ur 2003).

In the 1998 field season, a large Oval building was first identified in Area TC (Fig. 4). This structure², dated to the mid-third millennium B.C.E., was found to cover an area c. 45×50 m, organized around two central courtyards (Emberling and McDonald 2001). Internally, the building was divided into a number of rooms (Fig. 5), many of which contained objects associated with food storage and processing. Around the outer courtyard were rooms thought to have been used for production of bread. These included Rooms 4, 6, 7 and 8, which were used for grain storage, and the larger Room 2 (c. 2 x 6 m in area) which contained seven small bread ovens along the east and south walls (Emberling et al. 1999). The inner courtyard, by contrast, seems to have been more domestic in character, containing a small kitchen (Room 14) and a corridor (Room 12) with a drainage feature and a large number of broken pottery sherds and stones. This part of the building also had further storage areas thought to be used for agricultural produce, including Room 16, a reception/storage room with benches built along the outer walls and a mudbrick bin, and Room 15, another small store room. Also found in the building were 250 clay sealings from doors and packages, suggesting bureaucratic control over the produce stored and manufactured in the TC Oval. These sealings and features have led to the interpretation that the TC Oval was a public building associated with the administration of grain and bread rations to a segment of the wider population of Tell Brak (Emberling and McDonald 2003). The TC Oval building was almost entirely destroyed by fire close to the beginning of Akkadian imperial control in this region (Emberling and McDonald 2003). Upon excavation, it was discovered that the building had still been in use at the time of destruction and contained very significant concentrations of intact, wellpreserved charred cereal grain. In particular, Room 16 contained piles of pure grain alongside

² From here on, referred to as the TC Oval.




Fig. 3. CORONA satellite photo showing the 'hollow ways' radiating out from the central mound of Tell Brak (Ur 2003).

mixed piles of grain and chaff, suggesting that inhabitants were engaged in the final stages of crop processing at the time of the fire. This material was recovered and has been studied and analysed at the School of Archaeology, University of Oxford.

Previous archaeobotanical work at mid-third millennium B.C.E. Tell Brak

There have been a number of previous archaeobotanical studies carried out on material recovered from Tell Brak (e.g., Colledge 2003; Hald 2005, 2008), and one of these studies (Charles and Bogaard 2001) also focused on the mid-third millennium B.C.E. This previous study was completed on archaeobotanical material recovered from 1978-1984 excavations on both public and domestic areas of the site. The results of this study showed that several cereals, 2-row hulled barley, emmer and einkorn wheat, were commonly found during this period, whilst pulses were also present but much less frequent (Charles and Bogaard 2001). Spatial variation in sample composition indicated that there may have been a contrast between domestic and public production of agricultural goods during this period. For example, in Level 3 of Area FS, sampling of an Akkadian public building (Fig. 4) shows that hulled barley was ubiquitous, but pulses were entirely absent. By comparison, samples taken from domestic contexts in Areas CH and ER included pulses alongside various cereal species. These results led Charles and Bogaard (2001) to suggest that there were two separate, yet complementary, systems of production in existence during the third millennium B.C.E. at Tell Brak. First, a 'specialized institutional agriculture' administered by the temple focused on hulled barley and wheat production as a means of providing bread rations for workers and fodder for palace livestock. Second, a 'household-scale

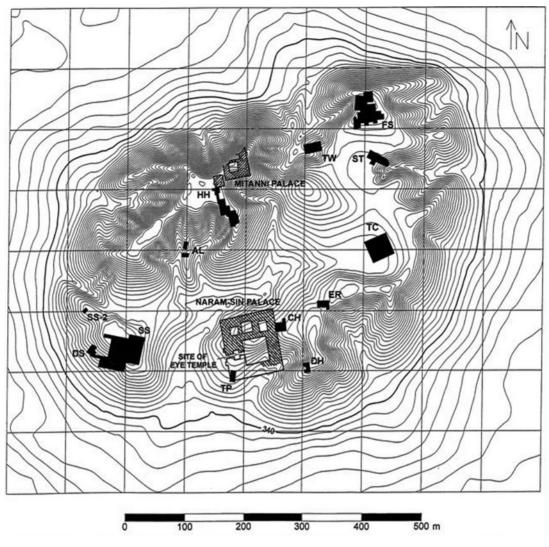


Fig. 4. Plan of the main mound at Tell Brak showing Area TC and other excavation areas (Emberling *et al.* 1999)

agriculture' included the private cultivation of a much wider range of crops including pulses, cereals and other species such as flax. Crop stable isotope analysis has also been carried out on this material as part of a larger investigation by Styring *et al.* (2017) into farming practices in northern Mesopotamia. These studies will be discussed below along with the new results presented in this paper to form a more comprehensive picture of agricultural production at Tell Brak during the mid-third millennium B.C.E.

Methods

Soil samples of 30–40 litres were taken systematically from every undisturbed archaeological unit in the TC Oval, resulting in 85 archaeobotanical samples. Areas of particular interest within the building were sampled using a grid system (Emberling and McDonald 2001) and on occasion, visible concentrations of charred plant remains were sampled at close intervals by hand to assist in the identification of spatial variation within the plant assemblage. All samples were processed using a flotation machine based on the French design (French 1971). Initial sample scanning was carried out to assess sample richness, with a target of 300 identified cereal grains. From this

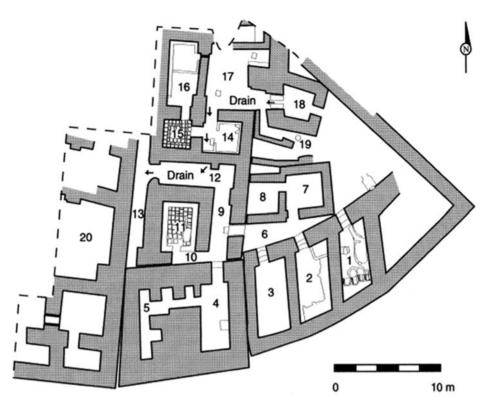


Fig. 5. Plan of Area TC and the Temple Oval building (Emberling & McDonald, 2001)

evaluation, 25 samples were chosen for part of a preliminary study undertaken by Mette Marie Hald and Mike Charles at the University of Sheffield (Emberling and McDonald 2001). Full quantification, identification and analysis of these 25 samples and a further selected 33 samples from the TC Oval were carried out at the School of Archaeology, University of Oxford from 2014–2018 (Table 1). Samples for full analysis were chosen due to their apparent archaeobotanical richness, the range of species represented, and their contextual provenance within the TC Oval.

All samples were sorted and identified using a Nikon stereomicroscope (x7–80); this included the re-analysis of plant remains identified during earlier studies so that a formal identification criterion could be standardised across the site. Charred plant items were identified using a comparative modern reference collection and relevant published resources such as the *Flora of Iraq* (Guest 1966; Townsend and Guest 1966–1988) and the *Nouvelle Flore du Liban et de la Syrie* (Mouterde 1966). Latin nomenclature for all plant remains follows Zohary *et al.* (2012) and Townsend and Guest (1966–1988). The minimum number of individuals (MNI) was used to quantify all plant remains by counting easily identifiable diagnostic plant item areas (Jones 1991). With regard to cereal grains, both embryo and apical ends were recorded separately, but only the most abundant category was used to determine the final grain total. Similarly, for glume wheat chaff, each glume base was scored individually, and spikelet forks were recorded as two glume bases. Seeds from wild or weed taxa were largely scored individually even when fragmented, except for when it was clear that broken fragments belonged to the same seed (cf. van der Veen 1992).

Correspondence analysis (CA) was used to explore relative compositional variation through the arrangement of samples along a set of axes based on species composition. Associations between species and/or samples are shown by the direction and distance in which they diverge from the central (origin) point of the plot. Samples that cluster have a relatively similar composition, whereas divergent samples are more compositionally distinct. CA was carried out using CANOCO 5 for Windows 8 (Ter Braak and Smilauer 2012). In all diagrams, axis 1 (which accounts for the most variation) was plotted horizontally and axis 2 vertically.

Room No.	No. of Samples
4	1
6	1
8	5
9	2
12	12
13	1
16	27
17	4
18	1
Ncy	3
Unknown	1
Total	58

 TABLE 1. The number of samples studied from the Tell Brak

 TC Oval building, by room number

Analysis of crop carbon and nitrogen stable isotope values was undertaken to infer water availability and soil nitrogen composition, in order to characterise crop growing conditions and arable land management practices. Within archaeological stable isotopic research, crop water availability is linked to the fractionation of carbon during photosynthesis, and crop manuring status can be inferred from the volatilisation of the lighter nitrogen isotope after soil enrichment. The relative stable isotope ratios of carbon and nitrogen can then be used to infer the extent of human crop management systems and the use of varying husbandry techniques.

Samples representing the four main cereal grain varieties, emmer wheat, hulled barley, 'small' barley and 'small' wheat, were selected from a range of contexts within the TC Oval as a means of assessing variation in crop growing conditions. In total, 41 subsamples, each containing ten homogenized cereal grains, were selected for analysis (Supplementary Table 1³). Cereal grains from representative samples were first screened using Fourier Transform Infrared Spectroscopy (FTIR) to identify possible post-depositional contamination. In each spectrum, peaks characteristic of carbonate contamination (870 and 720 cm⁻¹) were observed. A hydrochloric acid pre-treatment (following Vaiglova et al. 2014) was therefore used on all cereal grains to remove carbonate traces. Stable isotope analysis was conducted using a Sercon EA-GSL mass spectrometer at the Research Laboratory for Art History and Archaeology at the University of Oxford. All values were measured with reference to international standards and were calibrated using an internal alanine standard. For δ^{13} C determinations, isotope ratios were normalized to the Vienna Peedee Belemnite scale (VPDB) using IAEA-C6 and IAEA-C7 standards (Supplementary Table 2). Values for $\delta^{15}N$ were calculated against the atmospheric composition of N₂ using caffeine and IAEA-N2 standards (Supplementary Table 3). All calculations regarding crop stable isotope values were performed using the statistical programming language R (3.2.3). Calculation of Δ^{13} C values (following Farquhar *et al.* 1989) was accomplished using the δ^{13} C value of atmospheric CO₂ estimated from the AIRCO2 LOESS system (Ferrio et al. 2005). All results reported are also corrected for the minor effects of charring on $\delta^{13}C$ (by subtracting 0.11‰) and δ^{15} N (by subtracting 0.31‰) following Nitsch *et al.* (2015). Measurement uncertainties for δ^{13} C and $\delta^{15}N$ values were calculated using the within-run variability of the raw measurements and the known uncertainty of the two reference standards using the approximation method (Kragten 1994). The average measurement uncertainty for δ^{13} C was 0.094‰ and for δ^{15} N was 0.38‰. On the basis of the difference between the observed and known δ values of an in-house alanine and the long-term standard deviations of the alanine, accuracy or systematic error (u(bias)) was determined to be ± 0.125 for δ^{13} C and $\pm 0.2 \delta^{15}$ N (following the Szpak *et al.* 2017 protocol).

³ ALL Supplementary data are available at https://oracc.org/iraq/iraq85/diffeyetal/index.html#h_supplementarytable1.

159

Functional weed ecology was used to examine the intensity of crop cultivation and the level of labour input related to soil fertility. Discriminant analysis was used to make comparisons between modern weed floras grown under high- or low-input conditions and the archaeobotanical weed data presented in this paper. Modern studies were undertaken in a range of climatically varied regions including semi-arid regions of Morocco and southern Europe (Bogaard *et al.* 2018; Jones *et al.* 1999, 2000). Functional data on specific attributes (i.e., canopy height, canopy diameter, specific leaf area and leaf area per node: thickness) of arable weeds from known agricultural traits were gathered. Discriminant analysis was then performed using a combination of these functional weed traits that successfully separated the modern high- and low-input regimes, to produce a linear equation; this equation was then used to classify the TC Oval archaeobotanical samples based on the functional trait values of the weed species in each sample. Forty-six archaeobotanical samples, each containing ten or more weed seeds identified to species, were included in this analysis. IBM SPSS Statistics 22 was used to perform the discriminant analysis.

Results

Assemblage Overview

The 58 samples analysed from the TC Oval primarily contained a very large quantity of wellpreserved cereal grains, cereal chaff, pulses and weed seeds, as summarized in Fig. 6 (also Supplementary Table 4). Cereal grains were, by far, the dominant component of the assemblage, averaging 84%. By contrast cereal chaff (2%) and pulses (0.4%) were much less frequent. Weed/ wild seeds (average composition of 13.8% per sample) were slightly higher, with nine samples found to contain over 40% of these taxa. Sample compositions were compatible with the results of crop processing analysis⁴, which will be presented fully as part of a future paper discussing storage context and plant consumption activities within the TC Oval assemblage. Overall, crop processing analysis indicated that cereals recovered from Rooms 4, 6, 8, 9 and 16 had been through threshing, winnowing, coarse- and fine-sieving stages and were likely being stored before final consumption, an interpretation consistent with the proposed function of these rooms (see above). Samples from Rooms 12, 13, 17, 18 and the North Courtyard appear more mixed, potentially indicating their use for multiple activities including crop processing and grain storage.

Major Cereal Crops

Four different cereal species were identified from the TC Oval: 2-row hulled barley (*Hordeum vulgare* L.), the glume wheats emmer (*Triticum dicoccum* Schübl.) and einkorn (*Triticum monococcum* L.), and free-threshing wheat (*Triticum aestivum* L./*durum* Desf.). Of these, hulled barley was by far the most abundant component of the entire assemblage, totaling 563,629 grains and with 100% ubiquity across the assemblage (Fig. 7). By comparison, the wheat species appear in much smaller proportions; emmer wheat was the most commonly identified, in 55% (32/58) of samples, with free-threshing wheat and einkorn wheat present in 38% (22/58) and 22% (13/58) of samples, respectively. A similar ratio between the glume wheats was also observed in terms of identified glume bases. Emmer wheat chaff was present in 26% (15/58) of samples whilst einkorn wheat chaff was present in 10% (6/58) of samples (Table 2).

Other Cultivated Crops and Collected Plants

Several pulse crops were also identified within the TC Oval assemblage (Table 2), lentil (*Lens culinaris* Medik.) and grass pea (*Lathyrus sativus* L./*cicera* L.) being the most common, occurring in 21% (12/ 58) and 12% (7/58) of samples, respectively. The ubiquity and total number of these species were significantly lower than the cereals, however, suggesting that they were not purposely being stored within the building. There was also a small amount of collected fruit/nut material present within the assemblage. These included grape seeds (*Vitis* sp.), pistachio (*Pistacia* sp.) and almond

⁴ Based on a methodology developed by Jones (1984, 1987).

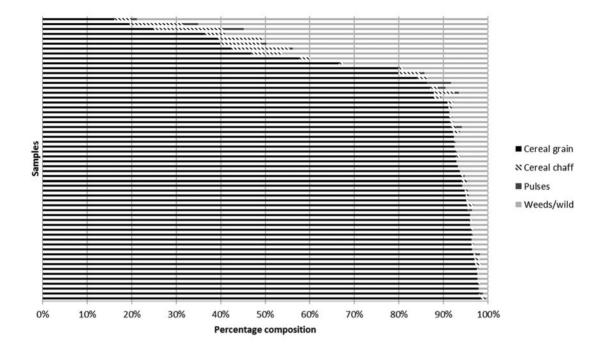


Fig. 6. Percentage stacked bar chart of all samples from Tell Brak showing the proportions of the four major categories of plant remains. Samples have been sorted to emphasize the contrast between those dominated by cereal grains and those dominated by weed/wild taxa

(*Amygdalus* sp.). The number of remains identified (all species had a ubiquity of under 10%) again suggests that these plant items were not being stored in the TC Oval, but were likely to have been gathered and consumed in other areas of the city (Hald 2005, 2008).

Weed/Wild Taxa

In total, 50 wild/weed taxa were identified from type to species level within the TC Oval, but only 17 were found in more than 10% of samples (see Supplementary Table 4 for full species list). The most frequently identified remains were those of the wild grasses, particularly three species of goat grass (*Aegilops crassa* Boiss., *speltoides* Tausch. and *tauschii* Coss.) and *Lolium* cf. *rigidum* Gaud. (see Table 3), as well as *Sinapis* cf. *arvensis* L., a species of wild mustard. These taxa are all common arable weeds from cultivated fields and disturbed habitats (Guest 1966) and are likely to have been found within the environs of Tell Brak. Additionally, the *Aegilops* species are known as crop mimics (Anderson 2006; Barrett 1983) and are very difficult to remove from the crop either in the field or during crop processing due to their appearance and size imitating that of domesticated cereals. There is no evidence that any of the wild/weed taxa were being cultivated as a crop, and certainly the total sum of remains identified is significantly lower when compared with the total sum of cereal grains.

Small Cereal Grain Varieties

Throughout the TC assemblage, a number of conspicuously small grains of barley (present in 86%, 50/58 samples) and wheat (present in 34%, 20/58 samples) were identified (Fig. 8). These grains ranged from 0.5–1.5 mm in length, when compared with 'normal' cereal grains which ranged from 3–4.5 mm. Morphologically, these grains appear to be small forms of domesticated *Hordeum vulgare* sp. and *Triticum* sp. rather than smaller wild species.

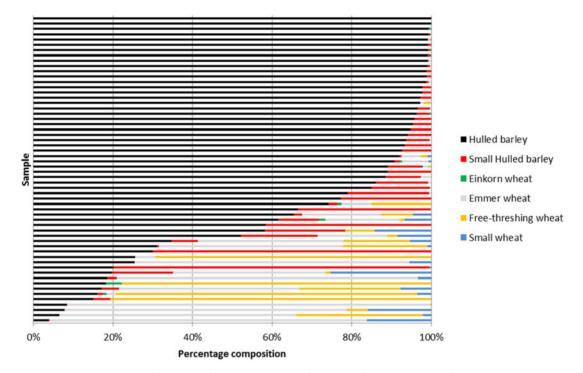


Fig. 7. Percentage stacked bar chart of all samples showing only major cereal proportions. Samples have been sorted to emphasize the contrast between those dominated by hulled barley grains and those dominated by emmer wheat grains

Plant item	Presence	Ubiquity (%)	Max/Sample	Sum	
Cereal grains					
Hordeum vulgare	58	100	193280	563629	
Hordeum vulgare (small)	50	86	33024	47914	
Triticum monococcum	13	22	256	732	
Triticum dicoccum	32	55	7579	28266	
Triticum aestivum/durum	22	38	3432	11136	
Triticum (small)	20	34	1112	4860	
Chaff					
Triticum dicoccum glume base	15	26	768	2128	
Triticum monococcum glume base	6	10	132	256	
Glume base indet.	22	38	384	1117	
Triticum aestivum/durum rachis	5	9	256	310	
Hordeum vulgare rachis	16	28	768	1242	
Culm node	21	36	128	376	
Pulses					
Lens culinaris	12	21	128	278	
Pisum sativum	2	3	8	9	
Lathyrus sativus	2 7	12	12	31	
Vicia ervilia	1	2	1	1	
Vicia/Lathyrus type	6	10	256	294	
Large pulse indet.	12	21	20	90	
Weeds					
Weed/wild chaff	54	93	18588	35317	
Weed/wild	58	100	2048	17786	

TABLE 2. Summary of the frequency and abundance of major plant taxa

Weedlwild taxa	Presence	Ubiquity (%)	<i>Max</i> /sample	Sum	
Aegilops crassa	38 66		538	1945	
Aegilops speltoides	24	41	768	1216	
Aegilops tauschii	28	48	397	1359	
<i>Gypsophila</i> cf. <i>pilosa</i> 17		29	160	784	
Lolium cf. rigidum	33	57	256	1222	
Sinapis cf. arvensis	14	24	1200	2780	
Vaccaria pyramidata	20	34	512	1232	

TABLE 3. Summary of the frequency and abundance of major weed/wild taxa



Fig. 8. Photos of the 'normal' and small hulled barley gain varieties (left) and 'normal' and small wheat grain varieties (right)

One hypothesis is that these smaller grains are 'tail' grains, or the small grains commonly found in the distal florets of the cereal ear (Hillman 1981). 'Tail' grains develop due to the process of floret growth within the ear. Glume primordia are initiated first, followed by the florets, after which spikelet growth decreases (Kirby and Appleyard 1987). This leads to a gradient of floret development within the ear, with the most mature florets occurring at the base and in the middle of the cereal ear, whilst the top florets tend to be underdeveloped. Glume wheat grains developing in these top or very bottom florets tend to be smaller than grains from the lower and middle florets, and in some cases a grain does not develop at all (Percival 1921). The terminal spikelet of emmer wheat contains a single grain, in contrast to the other two-grained spikelets. Tail grains of wheat and barley are approximately two-thirds the size of the larger grain but closely resemble them in shape. Under arid growing conditions or periods of drought, grain, especially at the extremities of the ear, may be under-developed or show signs of shrivelling due to the lack of water (Kirby 2002). Given the semi-arid nature of Tell Brak, the presence of 'tail' grains would not be implausible.

Within the TC Oval assemblage, however, the ratio of normal to small grains was lower than would normally be expected if small grains merely represented 'tail' grains⁵. Furthermore, 'tail' grains are

⁵ The ratios of normal to small grains in the TC Oval assemblage were: hulled barley = 563629:47914, emmer wheat = 29014:4860. The expected ratio of normal to 'tail' grains in unprocessed cereal ears are: hulled barley = 12:1, emmer wheat = 19:1 (these numbers are based on

observations made of reference material at the University of Oxford). The estimated ratios of normal to small grains in the TC Oval, if small grains represent 'tail' grains, should be hulled barley = 564501:47041, emmer wheat = 32180:1694.

normally removed, along with small weed seeds and chaff, by sieving during crop processing activities. Clean, stored cereal grain would, therefore, be likely to contain a much higher ratio of 'normal' grains to 'tail' grains than would be present in the unprocessed ear (Hillman 1981; Willcox 2004). As discussed above, the proportions of cereal grains, chaff and weed/wild seeds within the TC Oval assemblage suggest that these stored crops had been through the fine-sieving process. This evidence, combined with the ratios of normal to small grains identified in the assemblage, indicate that the small grains do not *primarily* represent 'tail' grains of the normal hulled barley and wheat crops.

A second hypothesis is that these small grains instead represent the cultivation of a distinct *variety* or landrace of small-grained domesticated wheat and hulled barley at Tell Brak. These varieties may have been developed specifically to tolerate arid conditions and could potentially have been grown in less well-watered locations to maximise the use of marginal farming areas. The interpretation of these small grains is explored in greater detail below, with reference to the results of crop stable isotope analysis. Importantly, these small-grained versions of barley and wheat do not resemble poorly developed grains but rather well developed grains of distinctly smaller absolute size (Fig. 8).

Compositional Analysis

Correspondence analysis was carried out on all samples to explore the relationships between cereal crops and associated weed/wild taxa. There are three discrete groups of samples (Fig. 9a–b), those dominated by hulled barley grains around the origin of the plot, those with relatively high proportions of glume wheat grains towards the right (positive) end of axis 1, and samples with a more variable composition of weed/wild taxa and free-threshing wheat toward the top (positive) end of axis 2 (see Supplementary Table 5 for correspondence analysis codes). Each group of samples also has a distinctive set of accompanying weed/wild taxa. Hulled barley-dominated samples contained primarily large-seeded grasses (e.g., *Aegilops* sp. and *Lolium rigidum* Gaud.). Glume wheat-dominated samples primarily contained *Galium* sp. and *Silene* sp., while the third grouping of samples had the widest range of species with significant quantities of *Gypsophila pilosa* Huds. and small-seeded legumes. These distinct groupings of cereals and weeds may indicate that each crop was grown under distinct husbandry conditions and that the inhabitants of Tell Brak used a variety of farming strategies.

Crop Stable Isotope Analysis

Crop stable isotope analysis was carried out on the grains of two-row hulled barley, emmer wheat, small barley, and small wheat (for full results of stable carbon and nitrogen isotope measurements see Supplementary Table 6). Figure 10 shows the Δ^{13} C values from the four cereal taxa. Overall, variability within each taxon is limited (standard deviations are all within $\pm 0.5\%$ – cf. Nitsch et al. 2015), suggesting that each cereal was cultivated under consistently similar growing conditions. Due to the physiological differences between wheat and barley, such as the earlier ripening of the latter (Araus et al. 1997; Wallace et al. 2013), an offset of positive 1.0‰ was applied to the large and small barley grains. An ANOVA test was used to investigate inter-taxa variability, and the results showed significant differences in Δ^{13} C values between the four cereals (F(3, 37) = 19.38, p = <0.0001). Further tests showed that the differences visible in Figure 10 are statistically significant, in particular the Δ^{13} C values of small barley are considerably different from all other taxa (see Table 4 for the results of all statistical tests). These results denote that whilst emmer wheat, small wheat and some hulled barley were grown under similar medium-low watering conditions, all of the small barley and a few of the hulled barley grains were grown under distinctly *drier* conditions. Overall, the Δ^{13} C values from all taxa are indicative of rain-fed farming rather than the use of artificial watering, but the values of small barley suggest that farmers exploited a range of growing conditions including the use of marginal arable land.

Stable nitrogen isotope values (δ^{15} N) were also measured from all four taxa (Fig. 11). These results showed a wide range of values and were more variable than would be expected from crops grown under consistent growing conditions (cf. Nitsch *et al.* 2015). Moreover, there were also significant differences *between* the values of hulled barley and the other three cereal taxa (see Table 5 for the




Fig. 9a. Correspondence analysis scatterplot of 41 taxa

results of statistical tests). The manuring bands constructed by Bogaard *et al.* (2013) for temperate Europe have been adjusted using past rainfall estimates (cf. Bar-Matthews & Ayalon, 2011) for Tell Brak to take into account ecosystemic enrichment in ¹⁵N caused by aridity (Styring *et al.* 2016, 2017). With this in mind, a number of samples still exhibit high δ^{15} N values that would exceed the enrichment caused by aridity alone. The use of manure has been extensively documented from Neolithic communities in south-east and central Europe (Bogaard *et al.* 2013; Vaiglova *et al.* 2021) and Bronze Age societies in the Middle East (Styring *et al.* 2017; Wilkinson 1982), where its use improved soil fertility and overall crop yields. The use of manure, however, was usually limited to the immediate settlement environs as it is not easily transportable over long distances (Halstead 2014). At Tell Brak, emmer wheat, small wheat and some of the small barley indicate medium to high levels of artificial enrichment and may reflect preferential manuring. By comparison, hulled barley and the remaining small barley appear to have been grown without the use of manure and/or in areas of the landscape with low levels of enrichment.

The combined results of carbon and nitrogen stable isotope analysis indicate that there was preferential treatment of certain crops in terms of both manuring and better watered soils. Overall, the low Δ^{13} C values of small barley suggest that this crop was grown in much drier conditions than the wheats and hulled barleys. Similarly, the low δ^{15} N values of hulled barley (normal and small-sized) indicate that these crops were cultivated on land without artificial enrichment, whilst wheat crops did receive the application of some manure/midden material.

Functional Ecological Analysis of Weeds and Intensity of Cultivation

The intensity of cultivation was assessed relative to known modern farming regimes, using the functional ecological analysis of weed data from the TC Oval. A discriminant function extracted to distinguish high- and low-intensity agricultural systems in southern Europe and Morocco

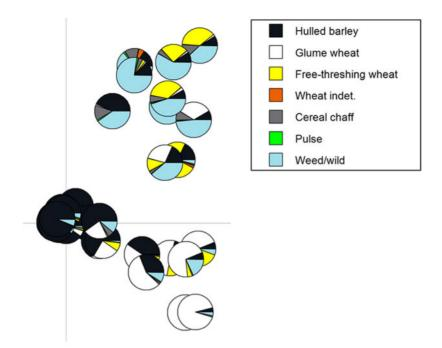


Fig. 9b. Correspondence analysis plot of 58 samples with samples represented as pie charts showing the proportions of major plant item categories

(Fig. 12a) was used to classify the archaeological samples, based on the functional ecological attributes of identified weed taxa (Bogaard *et al.* 2016, 2018). Of the functional attributes measured (see *Methods*, above), specific leaf area was found to be the most important attribute in terms of discriminating between both the ethnographic datasets and the archaeological data.

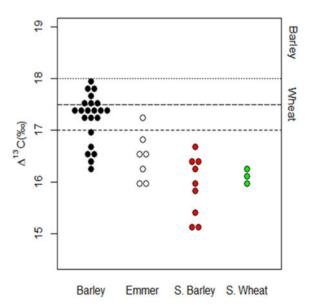


Fig. 10. Δ^{13} C values of the four major cereal taxa. The lower dashed line indicates the beginning of the 'wellwatered' zone for wheat. The middle and upper dotted lines indicate the beginning of the two potential 'wellwatered' zones for barley. S. Barley and S. Wheat refer to the small barley and wheat grain varieties

Statistical Test	Species	Results (1.0‰ offset)		
ANOVA	All	F(3,37) = 19.38, p = <0.0001		
Post-hoc Tukey's Test	Emmer-Barley	0.6465		
Post-hoc Tukey's Test	S. Barley-Barley	< 0.001		
Post-hoc Tukey's Test	S. Wheat-Barley	0.9679		
Post-hoc Tukey's Test	S. Barley-Emmer	< 0.001		
Post-hoc Tukey's Test	S. Wheat-Emmer	0.6643		
Post-hoc Tukey's Test	S. Wheat-S. Barley	0.0035		

TABLE 4. Results of an ANOVA test and post-hoc analysis conducted on the Δ^{13} C values from all cereals with a 1‰ offset applied to the barley

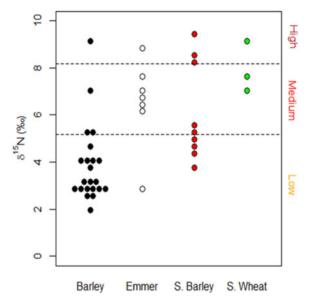


Fig. 11. δ^{15} N values of the four major cereal taxa, with manuring bands adjusted for aridity (after Styring *et al.* 2016, 2017)

TABLE 5. Results of an ANOVA test and post-hoc analysis on the $\delta^{15}N$ values of the four cereal taxa

Statistical Test	Species	Results
ANOVA	All	F(3,37) = 0.807, p = 4981
Post-hoc Tukey's Test	Emmer-Barley	0.0076
Post-hoc Tukey's Test	S. Barley-Barley	0.0160
Post-hoc Tukey's Test	S. Wheat-Barley	0.0034
Post-hoc Tukey's Test	S. Barley-Emmer	0.9596
Post-hoc Tukey's Test	S. Wheat-Emmer	0.6404
Post-hoc Tukey's Test	S. Wheat-S. Barley	0.3926

Figure 12b shows the results of this discriminant analysis and clearly demonstrates that the majority of samples from Tell Brak are located towards the low-intensity end of the spectrum, with only one sample classified as high-intensity. This sample was taken from Room 12 and had a mixed composition of hulled barley and glume wheat, but also the lowest probability classification in the assemblage (76%) suggesting that the categorization of this sample as high-intensity is not reliable. All other samples were classified with very high probabilities (over 90%), and 40 samples were classified with 100% probability. When compared with modern weed datasets, the Tell Brak

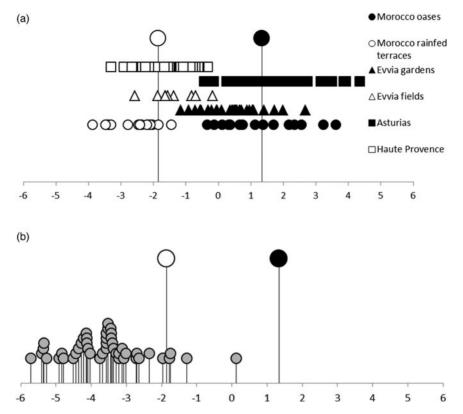


Fig. 12a. A combined plot of modern field survey samples in relation to the discriminant function extracted to distinguish between high (black) and low (white) intensity crop husbandry regimes, \mathbf{b} – Plot of Tell Brak samples in relation to the discriminant function extracted to distinguish between high and low intensity crop husbandry regimes

samples are significantly lower than all other results, but some points do correlate with samples from modern low-intensity agricultural regimes which are characterized by limited use of manuring, no large-scale irrigation, and low rates of disturbance (weeding and tillage), such as fields in Haute Provence, France and rain-fed terraces in Morocco. The results from Tell Brak suggest therefore that crops stored in the TC Oval were managed in a similar fashion. They also reinforce previous functional ecological analysis carried out on other mid-third millennium B.C.E. samples from Tell Brak (Bogaard *et al.* 2018) and are indicative of an extensive, low-input agricultural production system in use during this period.

Discussion

The Role of Cereals at Tell Brak

At Tell Brak, the cultivation and use of cereals is well attested from multiple periods (Colledge, 2003; Hald, 2008), and this evidence has been further strengthened by the results from the TC Oval building. Cereals appear to have been the primary source of food for human consumption, with by-products used for animal fodder, and cereals may also have been an important trading commodity between other settlements to the north and the major cities of southern Mesopotamia via the Euphrates River (Forrest *et al.* 2004). Of the cereals recovered from the TC Oval, 2-row hulled barley was by far the most commonly identified and was the dominant component of the entire assemblage. It is likely that the 2-row variety was favoured over the more productive 6-row due to its lower water requirements (Townsend *et al.* 1966: 85), whereas 6-row hulled barley has been recorded in southern Mesopotamia, presumably under irrigation (Renfrew 1984). All recovered hulled barley from the TC Oval was in a well processed state with very little barley

rachis or weed/wild remains identified. This level of cereal processing would have been very labour intensive and time-consuming, suggesting that this grain was intended for human consumption rather than for use as animal fodder.

The glume wheats, emmer and einkorn were also commonly recovered, albeit in much lower quantities than hulled barley grain. Of these species, emmer was the most frequently identified, whereas einkorn was only occasionally recognised, indicating that it may have been a crop contaminant of emmer rather than a cultivated crop in its own right. In a similar manner, free-threshing wheat was also found in only a small number of samples and often separate from the clean hulled barley grain. This would suggest that both glume wheat and free-threshing wheat were still important crops for the inhabitants of Tell Brak but that they were not the primary focus of production within the TC Oval building. Furthermore, if as suggested by Emberling and McDonald (2003) the TC Oval was a public building for the production and administration of grain rations to workmen, it is possible that the emmer and free-threshing wheat were intended for another form of domestic human consumption within the structure. Further discussions around crop consumption at Tell Brak will be part of a future paper on the TC Oval assemblage. This will combine crop processing data, storage context, and material culture with ongoing bioarchaeological research at the site to expand current interpretations of agricultural production and consumption at Tell Brak during the Bronze Age.

The Question of Trade and Crop Importation

A source of debate with regard to the agricultural economy of Tell Brak is to what extent the archaeobotanical cereal grains recovered from the TC Oval are representative of crops grown in the immediate environs of the city, or whether staple foods could have been imported from other urban settlements in northern Mesopotamia (McCorriston 1995; Wilkinson 2000). Varying lines of evidence including the identification of early stage crop processing activities from the mid-third millennium B.C.E. at Tell Brak (Charles and Bogaard 2001) and presence of sherd scatters and 'hollow ways' (Fig. 3; Ur 2003; Wilkinson 1994) indicate that some form of arable agriculture was taking place at the site. However, during this period, semi-arid conditions meant that Tell Brak was located in a marginal area for rain-fed agriculture and even small changes to annual rainfall levels could have had a catastrophic effect on crop production (Riehl 2009; Wilkinson 2003). This has led to suggestions that Tell Brak would not have been able to survive periods of even minor drought without the assistance of regional trade networks (Wilkinson 2000) In particular, it has been proposed that crops could have been imported from other sites further to the north, such as Tell Leilan, that were situated in wetter areas more favourable for rainfed agriculture (Smith, 2012; Weiss *et al.* 2002).

The limited textual sources from Tell Brak during the Early Bronze Age period have, however, precluded the identification of these trade networks and made it difficult to ascertain exactly where traded crops might have originated. Instead, the assessment of crop stable carbon isotope values provides direct evidence of the growing conditions relevant to crops from the site. With this in mind, it is possible to compare the Δ^{13} C values from crops stored in the TC Oval with values from mid-third millennium B.C.E. crops recovered from Tell Leilan (Styring *et al.* 2017), where higher rainfall levels would certainly have allowed for cultivation around the site, as well as other southerly sites in the middle Khabur valley (Riehl *et al.* 2014). Crops from the more northerly sites are expected to have been grown under wetter conditions due to the higher annual rainfall in this area. If the crops from the TC Oval originally came from these sites, the stable carbon isotope values should be similar to these northerly values. Comparison of the TC Oval results with values from Tell Leilan (Styring *et al.* 2017), however, indicates that the Tell Brak material was grown under significantly *drier* conditions overall (see Table 6). Furthermore, even the values from the TC Oval emmer wheat, thought to have been grown in relatively well-watered soils, still appear drier than glume wheats from Tell Leilan.

These results indicate that the TC Oval crops are unlikely to have been grown in the higher rainfall zone of Tell Leilan and, by extension, not at other northern sites located in higher rainfall conditions. Instead, the carbon stable isotope results from Tell Brak correlate roughly with carbon isotope results

TABLE 6. Results of Welch's two sample *t*-test between Δ^{13} C values from Tell Brak and Tell Leilan (based on Styring *et al.* 2017).

Statistical Test	Isotopic Analysis	Species	Sites	Results	
Welch's two sample <i>t</i> -test	Carbon	Hulled barley	Tell Brak - Tell Leilan	T(16.83) = -5.94, p = <0.005	
Welch's two sample <i>t</i> -test	Carbon	Emmer wheat	Tell Brak - Tell Leilan	T(5.77) = -8.03, p = 0.0002	

TABLE 7. Mean stable carbon isotope values measured from Tell Brak, Tell Leilan (based on Styring *et al.* 2017) and other mid-3rd millennium BCE sites within the middle Khabur valley (based on Riehl *et al.* 2014).

Site	Taxon	Mean $(\Delta^{13}C \%)$		
Tell Brak	Hulled barley	17.23		
Tell Brak	Small barley	15.91		
Tell Leilan	Hulled barley	18.10		
Tell Kerma	Hulled barley	15.88		
Tell Atij	Hulled barley	16.39		
Tell Raqa'i	Hulled barley	16.75		

from other mid-third millennium B.C.E. sites in the middle Khabur valley (Riehl *et al.* 2014) located within the same rainfall isohyet (see Table 7). Generally, the results from the TC Oval are a fraction higher than those from the middle Khabur sites, and this may reflect Tell Brak's slightly higher annual rainfall due to latitude, but overall comparison of these values indicates that the TC Oval crops were most likely to have been grown within the environs of Tell Brak. This does not lessen the role of Tell Brak with regard to the trade of goods and staple products with other sites in both northern and southern Mesopotamia, however, and it is likely that the site was mobilising as well as growing crops during this period (Powell 1990).

Evidence for agricultural practices from the TC Oval

The results of crop stable isotope analysis and functional ecology, from the crops stored in the TC Oval, combined with other archaeological and topographical evidence, provide insights into how the landscape around Tell Brak was farmed. Overall, agricultural production appears to have been large-scale and 'extensive' with relatively low inputs of labour, water and manure. Within this system, however, certain aspects of the farming regime would have been tailored to overcome the environmental challenges faced by the inhabitants of Tell Brak, specifically the preferential treatment of some cereal species.

The results of stable carbon isotope analysis of cereal grains suggest how the natural hydrology of the landscape around Tell Brak was exploited. In general, none of the cereal species appear to have been grown in markedly wet conditions, but a portion of the hulled barley and the small-grained barley variety do appear to have been grown in substantially drier conditions than the emmer or small-grained wheat. This could indicate that both varieties of hulled barley were grown in marginal soils for agriculture, possibly because barley is more tolerant of drought than wheat (Hillman 1985; Riehl 2009), while wheat was grown in better watered soils near the wadis. Certainly, the isotopic values from the small-grained barley represent the driest conditions found in the TC Oval assemblage, and it is likely that the production of this variety would have required less water than their larger grained counterparts (Alghabari and Zahid Ihsan 2018). To date, these smaller grain varieties have not been reported from other sites in Mesopotamia, suggesting that they may have been developed and cultivated specifically at Tell Brak to take advantage of the range of farming conditions present around the main mound.

The use of manure or any other form of fertilization for agriculture is barely mentioned in Bronze Age texts; as Postgate (1992: 172) suggests, it was perhaps of no concern to the official scribes. Use of manuring/middening in the fields at Tell Brak has, however, been documented archaeologically from scatters of third millennium B.C.E. abraded pottery sherds, supporting the identification of specific cultivation areas around the mound (Ur and Colantoni 2010; Wilkinson 1994). Similarly, manure use has been identified at Tell Brak through nitrogen stable crop isotope analysis (Bogaard et al. 2018; Styring et al. 2017) and suggests that individual households had access to cereals grown under a range of conditions. The results of nitrogen ($\delta^{15}N$) stable isotope analysis from the TC Oval seemingly mirror the carbon results discussed above, with a clear separation between the values for wheat and barley. Results from hulled barley and the majority of the small-grained barley fell within the lowest manuring band, indicating that manure/middening material had not been applied to the field in which these crops grew within the last 3+ years (Bogaard et al. 2007; Fraser et al. 2011). By contrast, the higher isotope values for emmer and small-grained wheat show that these crops were grown in soils artificially enriched through the application of medium-high inputs of manure. Furthermore, if wheat crops were grown in the better watered soils near the wadis, these alluvium soils would also be naturally enriched with nutrients (French 2003).

As discussed above, the use of manure has two limiting factors: availability and transportation. These limitations suggest that wheat crops were grown in immediate 'infield' areas of Tell Brak, where access to manure or household midden material would have been less constrained. By contrast, barley crops may have been cultivated in the 'outfield' region further from the urban centre. This model of landscape use fits with the 'halos' of sherd scatters located near the city (Ur 2003; Wilkinson 1994) and supports the existence of a manuring/middening spectrum which fades in intensity with distance from the main mound (Styring *et al.* 2017).

The cereal economy and crop production in north Mesopotamia

Evidence from the TC Oval fits with wider evidence for the cereal economy in Mesopotamia. Archaeobotanical evidence from sites in both northern and southern Mesopotamia, alongside documentary evidence from Tell Beydar (Van Lerberghe 1996) and palace archives in the south (Postgate 1992: 170), indicate that cereal cultivation was the backbone of the agricultural economy in this region during the Bronze Age (see Table 8 for summary of northern Mesopotamian sites in Syria with identified cereal grain remains). The staple cereal economy is thought to have supported the expansion of Late Chalcolithic populations during the early fourth millennium B.C.E., as well as sustaining these communities through a period of urban 'devolution' at the beginning of the Early Bronze Age (Wilkinson 2000) and the subsequent phase of re-urbanization that followed in the third millennium B.C.E. (Ur 2010).

The predominance of hulled barley seen at Tell Brak is consistent with data from a number of other sites in northern Mesopotamia, including Tell Leilan (Miller 1991) and Tell Bderi (van Zeist 1999). Archaeobotanical evidence from the Khabur Basin Project (McCorriston and Weisberg 2002), however, suggests that hulled barley was not always the primary cereal crop cultivated in this region. Instead they suggest that during the fifth and fourth millennia B.C.E., glume wheat was the dominant crop and that the cultivation and consumption of hulled barley did not expand until the early third millennium B.C.E. Evidence for these changes to cereal production systems have been identified from a number of sites, such as Tell es-Sweyhat in eastern Syria⁶ (Miller 1997), Tell Atij in western Syria (McCorriston 1995), and sites within the middle Khabur Basin (Hole 1991; Zeder 1994), and from cuneiform evidence in southern Mesopotamia (Jacobsen and Adams 1981). Reasons for this change from wheat to barley are often attributed to the period of aridity at the end of the fourth millennium B.C.E. and the greater tolerance of hulled barley to drought and saline conditions (Hillman 1985; Nesbitt 1996; Riehl 2009).

Other explanations suggest that increased hulled barley production was connected to an expansion in animal herding and equivalent need for large quantities of fodder (Miller 1997). This is supported

⁶ The lack of glume wheat grains identified at Tell es-Sweyhat could be due to the small number of samples recovered from this site.

Site	Region of Syria	C14 dates (if known)	Crops identified Hulled barley (2-row)	Hulled barley (6-row)	Barley indet.	Emmer wheat	Einkorn wheat	Glume wheat indet.	Free- threshing wheat	Cereal indet.	Reference
Emar	West-central									Х	Riehl, 1999
Hajji Ibrahim	West-central				Х	Х	Х				Miller, 1997
Tell al Raqa'i	East	2900-2600 BCE	Х					Х	Х		van Zeist, 1999/2000
Tell Atj	West		Х	Х	Х	Х	Х				McCorriston, 1995
Tell Bderi	East	3000-2300 BCE	Х			Х	Х				van Zeist, 1999/2000
Tell el'Abd	West		Х	Х				Х			Riehl, 2012
Tell es-Sweyhat	East	2400 BCE			Х	Х	Х		Х		van Zeist & Bakker-Heeres, 1988; Miller, 1997
Tell Kerma	West		Х			Х	Х		Х		McCorriston, 1995
Tell Mozan	East		Х			Х	Х		Х		Riehl, 2000
Tell Selenkahiye	West/central	2400 BCE	Х			Х	Х				van Zeist & Bakker-Heeres, 1985
Umm el-Marra	West	2500 BCE			Х			Х	Х		Miller, 1997; Schwartz <i>et al.</i> 2000

TABLE 8 - Summary of Bronze Age northern Mesopotamian sites in Syria with identified cereal remains

by texts from Tell Beydar that list hulled barley as a fodder crop (Van Lerberghe 1996), as well as a regional expansion in cattle herding during this period (Zeder 2003). At Tell Brak, glume wheat does appear to have been more prevalent than hulled barley during the Late Chalcolithic (Hald 2005). Hulled barley when identified, however, was found in a number of storage contexts and, contrary to the theory outlined above, was thought to have been destined for human consumption, in the form of bread or possibly beer (McCorriston and Weisberg 2002; Postgate 1992: 170), due to its highly processed condition (Hald 2005: 122). As discussed above, hulled barley from the TC Oval was recovered in a similarly well-processed state, suggesting that it was intended for human consumption.

In direct contrast to the increase in cultivation of hulled barley, the cultivation of glume wheats seems to have decreased within northern Mesopotamia during the Bronze Age. At Tell Brak, the occurrence of glume wheats decreased from the Early Uruk period (Colledge 2003), and in the north Syrian Euphrates region the cultivation of emmer wheat is radically reduced during the Early Bronze Age (van Zeist and Bakker-Heeres 1988). Similarly, when all the archaeobotanical results from Tell Brak are examined chronologically, a decrease in the cultivation and use of glume wheats is apparent (c.f. Hald 2008). This trend can also be seen in the TC Oval data. Glume wheat grain still forms an important portion of the assemblage but was recovered in significantly lower quantities when compared with hulled barley. There have been a number of theories regarding this decrease in glume wheat production, including social choice and the worsening climatic conditions present in the Late Uruk period favouring the production of hulled barley. McCorriston and Weisberg (2002) also suggest that the reduced visibility of glume wheat within the archaeobotanical record during the third millennium B.C.E. is because these cereals require different methods of processing and so were stored separately from free-threshing hulled barley crops. Certainly, extra crop processing stages are needed to de-husk glume wheat spikelets (Hillman 1985; Jones 1990) leading to the suggestion that they were grown primarily within the domestic sphere and stored at the level of the individual household (McCorriston and Weisberg 2002) rather than in large public buildings such as the TC Oval.

The results of crop stable isotope analysis from the TC Oval and the theory of 'extensive' crop production at mid-third millennium B.C.E. Tell Brak, as suggested by functional ecological analysis, also correlate with the findings of other stable isotope studies from sites such as Tell Leilan, Hamoukar, Tell Sabi Abyad and Tell Zeidan in northern Mesopotamia. Previous work by Riehl *et al.* (2014) and Styring *et al.* (2017) has found that there appears to be no significant changes to crop Δ^{13} C values from the Ubaid period to the Bronze Age (5300–2500 cal. B.C.E.) at all sites in this region, a factor that would be expected if crops were reliant solely on variable annual rainfall. Instead, this lack of isotopic variation indicates that there was some type of water resource management, even if this was only the strategic sowing of certain crops in better-watered soils around the site. Work by Styring *et al.* (2017) has also shown that wheats and pulses, throughout sites in northern Mesopotamia, tend to be better watered than hulled barley crops. This again corresponds directly with the stable isotope results from the TC Oval and indicates that the preferential treatment of some crops was a strategy to maximise yields in poor arable conditions at Late Chalcolithic and Bronze Age settlements in this region, rather than a practice unique to one site.

In terms of nitrogen crop stable isotope analysis, results from Araus *et al.* (2014) and Styring *et al.* (2017) indicate that there was a general decrease in cereal grain δ^{15} N values through time at various sites in the Near East and northern Mesopotamia. This has been linked with an overall decrease in soil fertility due to the increased exploitation of arable areas (Araus *et al.* 2014) and the cultivation of more marginal agricultural zones. Additionally, Styring *et al.* (2017) have linked the decrease in δ^{15} N values with an equivalent increase in site size at Tells Leilan, Hamoukar, Sabi Abyad, Zeidan and Brak as populations expanded during the Bronze Age. Increased population sizes would have required the production of greater quantities of grain and the expansion of agricultural areas beyond the immediate environs of the main settlement. These 'outfield' plots would necessarily receive lower inputs of manure due to the difficulty associated with the transportation of this resource over long distances. The combined stable isotope and functional

ecology results from the TC Oval seem to fit within this model (Styring *et al.* 2017) and, as was discussed above, may indicate that wheat crops were grown within the 'infield' areas close to the Tell Brak main mound whilst barley was primarily cultivated within the 'outfield'. The combination of these crops within the same storage area then would suggest that agricultural land ownership was spread over both of these disparate areas and that this spatially variable method of production may have been a risk-buffering mechanism.

Conclusion

The multi-stranded analysis of archaeobotanical material recovered from the TC Oval has provided a wealth of new information about agricultural production at Tell Brak in the mid-third millennium B. C.E. The use of traditional archaeobotanical techniques, combined with crop stable isotope analysis and functional weed ecology, has shown not only what was being grown, but also potentially how it was being grown and where. The TC Oval itself seems to have played an important administrative role at the site as a storage depot for fully processed cereal grains, as well as potentially a centre for the distribution of worker's rations. Within the building, the predominance of clean hulled barley suggests that, contrary to previous theories, hulled barley was prepared for human consumption, although this would not preclude its use as a fodder crop as well. Additionally, the identification of small-grained varieties of hulled barley and glume wheat indicates that the farmers of Tell Brak were growing a wider range of cereal varieties, including small-grained versions suited to poor growing conditions, than has been identified from other sites in the region. The use of crop stable isotope analysis has revealed that these different cereal crops were likely grown in different areas of the Tell Brak landscape to take advantage of the uneven environmental conditions. These results suggest that glume wheat crops were grown in wetter soils associated with the nearby wadis, while hulled barley, and the small barley variety in particular, were grown in drier areas with little artificial enrichment.

This use of both 'infield' and 'outfield' areas around the main city would have allowed the cultivation of large areas of land with limited labour resources while also maximising the potential arable yield by exploiting the stress-tolerant nature of barley in marginal environmental conditions. Finally, comparisons with carbon stable isotope studies from other nearby sites within the Upper Khabur plain suggest that the crops stored in the TC Oval were not imported from areas with higher precipitation levels to the north. Instead, the stored crops appear to have been grown locally, in the arable catchment surrounding the city. Overall, these results indicate that, even though mid-third millennium B.C.E. Tell Brak was located in a semi-arid region on the edge of the 'zone of uncertainty' (Wilkinson *et al.* 2014), careful agricultural management and regime choice allowed farmers to overcome environmental challenges and maximise arable production.

Bibliography

- Alghabari F. and M. Zahid Ihsan. 2018. "Effects of drought stress on growth, grain filling duration, yield and quality attributes of barley (Hordeum vulgare L.)". *Bangladesh Journal of Botany* 47(3): 421–428.
- Anderson R. L. 2006. "A rotation design that aids annual weed management in a semiarid region" in H. P. Singh,
 R. D. Batish and K. R. Kohli, eds. *Handbook of Sustainable Weed Management*. London: Food Product Press, The Haworth Press, pp. 159–177.
- Araus, J. L., A. Febrero, R. Buxo, M. Camalich, D. Martin, F. Molina, M. Rodriguez-Ariza, and I. Romagosa. 1997. "Changes in carbon isotope discrimination in grain cereals from different regions of the western Mediterranean Basin during the past seven millennia. Palaeoenvironmental evidence of a differential change in aridity during the late Holocene" *Global Change Biology* 3(2): 107–118.
- J. P. Ferrio, J. Voltas, M. Aguilera and R. Buxó. 2014. "Agronomic conditions and crop evolution in ancient Near East agriculture". *Nature communications* 5: 3953.
- Bar-Matthews, M., A. Ayalon, M. Gilmour, A. Matthews and C.J. Hawkesworth. 2003. "Sea-land oxygen isotopic relationships from planktonic foraminifera and speleothems in the Eastern Mediterranean region and their implication for palaeorainfall during interglacial intervals". *Geochemica et Cosmochimica Acta* 67(17): 3181–3199.
- and A. Ayalon. 2011. "Mid-Holocene climate variations revealed by high-resolution speleothem records from Soreq Cave, Israel and their correlation with cultural changes". *The Holocene* 21(1): 163–171.
- Barrett, S. C. H. 1983. "Crop mimicry in weeds". Economic Botany 37: 255-282.

- Bogaard, A., T. H. E. Heaton, P. Poulton and I. Merbach. 2007. "The impact of manuring on nitrogen isotope ratios in cereals: Archaeological implications for reconstruction of diet and crop management practices". *Journal of Archaeological Science* 34: 335–343.
- R. A. Fraser, T. H. E. Heaton, M. Wallace, P. Vaiglova, M. Charles, G. Jones, R. Evershed, A. K. Styring, N. H. Andersen, R.-M. Arbogast, L. Bartosiewicz, A. Gardeisen, M. Kanstrup, U. Maier, E. Marinova, L. Ninov, M. Schäfer and E. Stephan. 2013. "Crop manuring and intensive land management by Europe's first farmers". *Proceedings of the National Academy of Sciences* 110 (31): 12589–12594.
- J. Hodgson, E. Nitsch, G. Jones, A. Styring, C. Diffey, J. Pouncett, C. Herbig, M. Charles, F. Ertuğ, O. Tugay, D. Filipovic and R. Fraser. 2016. "Combining functional weed ecology and crop stable isotope ratios to identify cultivation intensity: A comparison of cereal production regimes in Haute Provence, France and Asturias, Spain". Vegetation History and Archaeobotany 25: 57–73.
- A. Styring, M. Ater, Y. Hmimsa, L. Green, E. Stroud, J. Whitlam, C. Diffey, E. Nitsch, M. Charles, G. Jones and J. G. Hodgson. 2018. "From traditional farming in Morocco to early urban agroecology in northern Mesopotamia: Combining present-day arable weed surveys and crop 'isoscapes' to reconstruct past agrosystems in (semi-)arid regions". *Environmental Archaeology* 23: 303–322.
- Bottema, S. and R. T. J. Cappers. 2000. "Palynological and archaeobotanical evidence from Bronze Age Northern Mesopotamia" in R. M. Jas, ed. *Rainfall and agriculture in Northern Mesopotamia*. Netherlands: Historisch-Archaeologisch Instituut te Istanbul, pp. 38–70.
- Charles, M. and A. Bogaard. 2001. "Third-millennium BCE Charred Plant Remains from Tell Brak" in D. Oates, J. Oates and H. McDonald, eds. *Excavations at Tell Brak Vol. 2: Nagar in the third millennium BCE*. Cambridge: McDonald Institute for Archaeological Research, pp. 301–326.
- H. Pessin and M. M. Hald. 2010. "Tolerating change at Late Chalcolithic Tell Brak: Responses of an early urban society to an uncertain climate". *Environmental Archaeology* 15(2): 183–198.
- Colledge, S. 2003. "Plants and People" in R. Matthews, ed. *Excavations at Tell Brak Vol 4: Exploring an Upper Mesopotamian regional centre, 1994–1996*. London: British School of Archaeology in Iraq, pp. 389–416.
- Deckers, K. 2011. "Bronze Age archaeological sites in the landscape: On the former distribution and density of deciduous oak in northern Syria" in N. J. Conard, P. Drechsler and A. Morales, eds. *Between Sand and Sea. The Archaeology and Human Ecology of Southwestern Asia.* Tübingen: Kerns Verlag, pp. 177–190.
- and H. Pessin. 2010. "Vegetation development in the middle Euphrates and Upper Jazirah (Syria/Turkey) during the Bronze Age" *Quaternary Research* 74: 216–226.
- Emberling, G. 2002. "Political control in an Early State: The Eye Temple and the Uruk expansion in Northern Mesopotamia" in L. Al- Gailani Werr, J. Curtis, H. Martin. A. McMahon, J. Reade and J. Oates, eds. Of Pots and Plans: Papers on the Archaeology and History of Mesopotamia and Syria Presented to David Oates in Honour of his 75th birthday. London: NABU Publications, pp. 82–90.
- J. Cheng, T. E. Larsen, H. Pittman, T. B. B. Skuldboel, J. Weber and H. T. Wright. 1999. "Excavations at Tell Brak 1998: Preliminary Report". *Iraq* 61: 1–41.
- ----- and H. McDonald. 2001. "Excavations at Tell Brak 2000: Preliminary Report". Iraq 63: 21-54.
- ----- and H. McDonald. 2003. "Excavations at Tell Brak 2001-2002: Preliminary Report". Iraq 65: 1-75.
- Farquhar, G. D., J. R. Ehleringer and K. T. Hubick. 1989. "Carbon isotope discrimination and photosynthesis". Annual Review of Plant Physiology and Plant Molecular Biology 40: 503–537.
- Ferrio, J. P., J. L. Araus, R. Buxó, J. Voltas and J. Bort. 2005. "Water management practices and climate in ancient agriculture: inferences for the stable isotope composition of archaeobotanical remains". *Vegetation History and Archaeobotany* 14(4): 510–517.
- Forrest, J. D., L. Mori, T. Guilderson and H. Weiss. 2004. "The Akkadian administration on the Tell Leilan acropolis". *Poster presented at the 4th ICAANE, Berlin, Germany 2004.*
- Fraser, R., A. Bogaard, T. H. E. Heaton, M. Charles, G. Jones, B. T. Christensen, P. Halstead, I. Merbach, P. Poulton, D. Sparkes and A. K. Styring. 2011. "Manuring and stable nitrogen isotope ratios in cereals and pulses: Towards a new archaeobotanical approach to the inference of land use and dietary practices" *Journal of Archaeological Science* 38: 2790–2804.
- French, D. H. 1971. "An experiment in water-sieving" Anatolian Studies 21: 59-64.
- French, C. 2003. Geoarchaeology in Action. London: Routledge.
- Guest, E. 1966. Flora of Iraq, Vol, 1. Baghdad: Ministry of Agriculture.
- Hald, M. M. 2005. Agricultural developments in northern Mesopotamia in the Uruk period. Unpublished PhD thesis, Department of Archaeology, University of Sheffield.
- 2008. A Thousand Years of Farming: Late Chalcolithic Agricultural Practice at Tell Brak in Northern Mesopotamia. Oxford: BAR International Series 1880.
- Halstead, P. 2014. *Two Oxen Ahead: Pre-mechanized Farming in the Mediterranean*. Oxfford: Oxford University Press.

- Hijmans, R. J., S. E. Cameron, J. L. Parra, P. G. Jones and A. Jarvis. 2005. "Very high resolution interpolated climate surfaces for global land areas" *International Journal of Climatology* 25(15): 1965–1978.
- Hillman, G. 1981. "Reconstructing crop husbandry practices from charred remains of crops" in R. Mercer, ed. *Farming Practice in British Prehistory.* Edinburgh: Edinburgh University Press, pp. 123–162.
- 1985. "Traditional husbandry and processing of archaic cereals in recent times: The operations, products and equipment that might feature in Sumerian texts. Part II: the free-threshing cereals" *Bulletin on Sumerian Agriculture* 2: 1–31.
- Hole, F. 1991. "Middle Khabur settlement and agriculture in the Ninevite 5 period" *Bulletin of the Canadian* Society for Mesopotamian Studies 21: 1–15.
- and B. F. Zaitchik. 2007. "Policies, plans, practice, and prospects: Irrigation in northeastern Syria" Land Degradation & Development 18: 133–152.
- Jacobsen, T. and R. M. Adams. 1981. "Salt and silt in ancient Mesopotamian agriculture" Science 128: 1251-1258.
- Jones, G. 1984. "Interpretation of archaeological plant remains: Ethnographic models from Greece" in W. van Zeist and W. A. Casparie, eds. *Plants and Ancient Man.* Rotterdam: Balkema, pp. 43–61.
- 1987. "A statistical approach to the archaeological identification of crop processing" Journal of Archaeological Science 14: 311–323.
- 1990. "The application of present-day cereal processing studies to charred archaeobotanical remains". Circaea 6(2): 91–96.
- 1991. "Numerical analysis in archaeobotany" in W. van Zeist, K. Wasylikowa and K.-E. Behre, eds. Progress in Old World Palaeoethnobotany. Rotterdam: Balkema, pp. 3–80.
- A. Bogaard, P. Halstead, M. Charles and H. Smith. 1999. "Identifying the intensity of crop husbandry practices on the basis of weed floras". Annual of the British School at Athens 94: 167–189.
- A. Bogaard, M. Charles and J. Hodgson. 2000. "Distinguishing the effects of agricultural practices relating to fertility and disturbance: A functional ecological approach in archaeobotany". *Journal of Archaeological Science* 27: 1073–1084.
- Kirby, E. J. M. 2002. "Botany of the wheat plant" in B. C. Curtis, S. Rajaram and H. Gomez Macpherson, eds. Bread wheat: Improvement and Production, Rome: Food and Agriculture Organisation, pp. 45–56.
- Kragten, J. 1994. "Tutorial review. Calculating standard deviations and confidence intervals with a universally applicable spreadsheet technique" *Analyst* 119(10): 2161–2165.
- Lawrence, D., G. Philip, G. and M. de Gruchy. 2021. "Climate change and early urbanism in Southwest Asia: A review". *WIREs Climate Change* 13(1): doi:10.1002/wcc.741
- Lloyd, S. 1984. *The Archaeology of Mesopotamia from the Old Stone Age to the Persian Conquest*. London: Thames & Hudson.
- Matthews, R. 2004. Excavations at Tell Brak 4: Exploring an Upper Mesopotamian Regional Centre, 1994–1996. Cambridge: McDonald Institute Monographs.
- McCorriston, J. 1995. "Preliminary archaeobotanical analysis in the Middle Habur valley, Syria and studies of socioeconomic change in the early third millennium BCE". Bulletin of the Canadian Society for Mesopotamian Studies 29: 33–46.
- and S. Weisberg. 2002. "Spatial and Temporal Variation in Mesopotamian Agricultural Practices in the Khabur Basin, Syrian Jazira". *Journal of Archaeological Science* 29: 485–498.
- McMahon, A. and J. Oates. 2007. "Excavations at Tell Brak, 2006-2007". Iraq 69: 145-171.
- Menze, B. H. and J. Ur. 2012. "Mapping patterns of long-tmer settlement in Northern Mesopotamia at a large scale. *Proceedings of the National Academy of Sciences* 109(14): 778–787.
- Miller, N. 1991. "The Near East" in W. Van Zeist, K. Wasylikowa and K-E. Behre, eds. *Progress in Old World Palaeoethnobotany*. Rotterdam: Balkema, pp. 133–160.
- 1997. "Farming and herding along the Euphrates: Environmental constraint and cultural choice (fourth to second millennia BCE)" in R. Zettler, ed. Subsistence and Settlement in a Marginal Environment: Tell es-Sweyhat, 1989–1995 Preliminary Report, MASCA Research Papers 14. Philadelphia: University of Pennsylvania Museum, pp. 95–122.
- Mouterde, P. 1966. Nouvelle flore du Liban et de la Syrie. Beyrouth: Editions de l'Imprimerie catholique.
- Nesbitt, M. 1996. "Chalcolithic crops from Kuruçay Höyük: An interim report" in R. Duru, ed. *Kuruçay Höyük II: Results of the excavations 1978–1988 the late Chalcolithic and Early Bronze settlements.* Ankara: Türk Tarih Kurumu Basimevi, pp. 134–144.
- Nitsch, E. K., M. Charles and A. Bogaard. 2015. "Calculating a statistically robust δ13C and δ15N offset for charred cereal and pulse seeds" *Science and Technology of Archaeological Research* 1: 1–4.
- Oates, D. 1990. "Innovations in Mud-brick: Decorative and Structural Techniques in Ancient Mesopotamia" World Archaeology 21(3): 388–406.
- —— and J. Oates. 1993. "Excavations at Tell Brak, 1992–93" Iraq 44: 187–204.

- and J. Oates. 2001. "Archaeological Reconstruction and Historical Commentary" in D. Oates, J. Oates and H. McDonald, eds. *Excavations at Tell Brak Vol. 2: Nagar in the third millennium BCE*. Cambridge: McDonald Institute for Archaeological Research, pp. 379–396.
- J. Oates and H. McDonald. 2001. *Excavations at Tell Brak, Vol. 2: Nagar in the third millennium BCE*. Cambridge: McDonald Institute for Archaeological Research.
- Oates, J., A. McMahon, P. Karsgaard, S. al-Kuntar and J. Ur. 2007. "Early Mesopotamian Urbanism: a new view from the north". *Antiquity* 81: 585–600.
- Percival, J. 1921. The wheat plant: a monograph. London: Duckworth and Co.
- Postgate, J. N. 1992. Early Mesopotamia: Society and Economy at the Dawn of History, London: Routledge.
- Powell, M. A. 1990. "Urban-Rural interface: Movement of goods and services in a third millennium city-state" in E. Aerts and H. Klengel, eds. *The town as regional economic centre in the ancient Near East*. Leuven: Leuven University Press, pp. 7–14.
- Renfrew, C. 1984. Approaches to Social Archaeology. Edinburgh University Press: Edinburgh.
- Riehl, S. 1999. "Archäobotanik in der Troas". Studia Troica 9: 367-409.
- 2000. "Erste Ergebnisse der archäobotanischen Untersuchungen am Tall Mozan/Urkesh". Mitteilungen der Deutschen Orient-Gesellschaft zu Berlin 132: 229–238.
- 2009. "Archaeobotanical evidence for the interrelationship of agricultural decision-making and climate change in the ancient Near East" *Quaternary International* 197: 93–114.
- 2012. "Variability in ancient Near Eastern environmental and agricultural development" Journal of Arid Environments 86: 113–121.
- K. E. Pustovoytov, H. Weippert, S. Klett and F. Hole. 2014. "Drought stress variability in ancient Near Eastern agricultural systems evidenced by δ13C in barley grain" *Proceedings of the Natural Academy of Sciences* 111: 12348–12353.
- Schwartz, G., H. Curvers, F. Gerritsen, J. MacCormack, N. Miller and J. Weber. 2000. "Excavation and Survey in the Jabbul Plain: The Umm et-Marra Project 1996–1997". American Journal of Archaeology 104: 419–462.
- Smith, A. 2012. "Akkadian and Post-Akkadian plant use at Tell Leilan", in H. Weiss, ed. Seven Generations Since the Fall of Akkad (Studia Chaburensia, 3), Weisbaden: Harrassowitz, pp. 225–240.
- Styring, A. K., M. Ater, Y. Hmimsa, R. Fraser, H. Miller, R. Neef, J. A. Pearson and A. Bogaard. 2016. "Disentangling the effect of farming practice from aridity on crop stable isotope values: A presentday model from Morocco and its application to early farming sties in the eastern Mediterranean". *The Anthropocene Review* 3: 1–21.
- M. Charles, F. Fantone, M. M. Hald, A. McMahon, R. H. Meadow, G. K. Nicholls, A. K. Patel, M. C. Pitre, A. Smith, A. Soltysiak, G. Stein, J. Weber, H. Weiss, and A. Bogaard. 2017. "Isotope evidence for agricultural extensification reveals how the world's first cities were fed". *Nature Plants* 3: 1–11.
- Szpak, P., J. Metcalfe and R. Macdonald. 2017. "Best practices for calibrating and reporting stable isotope measurements in archaeology". *Journal of Archaeological Science: Reports* 13: 609–616.
- Ter Braak, C. F. J. and P. Smilauer. 2012. CANOCO for Windows version 4.5. Wageningen: Centre for Biometry.
- Townsend, C. C. and E. Guest. 1966–1985. Flora of Iraq. Baghdad: Ministry of Agriculture.
- Ur, J. 2003. "CORONA satellite photography and ancient road networks: A northern Mesopotamian case study". Antiquity 77 (295): 102–115.
- 2010. "Cycles of Civilization in Northern Mesopotamia, 4400-2000 BCE". Journal of Archaeological Research 18(4): 387–431.
- and C. Colantoni. 2010. "The Cycle of Production, Preparation, and Consumption in a Northern Mesopotamian City" in E. Klarich, ed. *Inside Ancient Kitchens: New Directions in the Study of Daily Meals and Feasts.* Boulder: University Press of Colorado, pp. 55–82.
- P. Karsgaard and J. Oates. 2011. "The Spatial Dimensions of Early Mesopotamian Urbanism: The Tell Brak Suburban Survey, 2003–2006". *Iraq* 73: 1–19.
- Vaiglova, P., C. Snoeck, E. Nitsch, A. Bogaard and J. Lee-Thorp. 2014. "Impact of contamination and pretreatment on stable carbon and nitrogen isotopic composition of charred plant remains". *Rapid Communications in Mass Spectrometry* 28(23): 2497–2510.
- J. Coleman, C. Diffey, V. Tzevelekidi, M. Fillios, M. Pappa, P. Halstead, S. M. Valamoti, W. Cavanagh, J. Renard, M. Buckley and A. Bogaard. 2021. "Exploring diversity in Neolithic agropastoral management in mainland Greece using stable isotope analysis". *Environmental Archaeology* https://doi.org/10.1080/14614103.2020.1867292.
- Van Lerberghe, K. 1996. "The Livestock" in F. Ismail, W. Sallaberger, P. Talon and K. Van Lerberghe, eds. Administrative Documents from Tell Beydar (Season 1993–1995). Subartu II, pp. 107–117.
- van der Veen, M. 1992. Crop Husbandry Regimes. Sheffield: J. R. Collis.
- van Zeist, W. 1999/2000. "Third to first millennium BCE plant cultivation on the Khabur, North-Eastern Syria". *Palaeohistoria* 41/42: 111–125.

- and J. A. H. Bakker-Heeres. 1985. "Archaeobotanical studies in the Levant 4. Bronze Age sites on the north Syrian Euphrates". *Palaeohistoria* 27: 247–316.
- and J. A. H. Bakker-Heeres. 1988. "Archaeobotanical studies in the Levant 1. Neolithic sites in the Damascus basin: Aswad, Ghoraifé, Ramad". *Palaeohistoria* 24: 165–256.
- Wallace, M., G. Jones, M. Charles, R. Fraser, P. Halstead, T. H. E. Heaton and A. Bogaard. 2013. "Stable carbon isotopes analysis as a direct means of inferring crop water status and water management practices". *World Archaeology* 45: 388–409.
- Weiss, H. 1986. "The origins of Tell Leilan and the conquest of space in third millennium Mesopotamia" in H. Weiss, ed. *The Origins of Cities in Dry-Farming Syria and Mesopotamia in the Third Millennium B.C.* Guilford: Four Quarters Publishing Co., pp. 71–108.
- F. deLillis, D. deMoulins, J. Eidem, T. Guilderson, U. Kasten, T. Larsen, L. Mori, L. Ristvet, E. Rova and W. Wetterstrom. 2002. "Revising the contours of history at Tell Leilan". Annales Archéologiques Arabes Syriennes Cinquantenaire 45: 59–74.
- Wilkinson, T. J. 1982. "The Definition of Ancient Manured Zones by Means of Extensive Sherd-Sampling Techniques". *Journal of Field Archaeology* 9 (3): 323–333.
- 1994. "The structure and dynamics of dry-farming states in upper Mesopotamia [and comments and reply]". Current Anthropology 35: 483–520.
- 2000. "Regional approaches to Mesopotamian archaeology: The contribution of archaeological surveys". Journal of Archaeological Research 8: 219–267.
- ----- 2003. Archaeological Landscapes of the Near East. Tucson: University of Arizona Press.
- C. A. I. French, W. Matthews and J. Oates. 2001. "Geoarchaeology, Landscape and the Region" in D. Oates, J. Oates amd H. McDonald, eds. *Excavations at Tell Brak Vol. 2: Nagar in the third millennium BCE*. Cambridge: McDonald Institute for Archaeological Research, pp. 1–14.
- G. Philip, J. Bradbury, R. Dunford, D. Donoghue, N. Galiatsatos, D. Lawrence, A. Ricci and S. L. Smith. 2014. "Contextualizing Early Urbanization: Settlement Cores, Early States and Agro-pastoral strategies in the Fertile Crescent during the fourth and third millennia BCE". Journal of World Prehistory 27: 43–109.
- Willcox, G. 2004. "Measuring grain size and identifying Near Eastern cereal domestication: evidence from the Euphrates Valley". *Journal of Archaeological Science* 31(2): 145–150.
- 2014. "Food in the Early Neolithic of the Near East" in L. Milano ed. Paleonutrition and food practices in the ancient Near East. Padova: Monographs Vol. XIV, pp. 1–10.
- Zeder, M. A. 1994. "After the revolution: Post-Neolithic subsistence in northern Mesopotamia". American Anthropologist 96: 97–126.
- 2003. "Food provisioning in Urban Societies: A View from Northern Mesopotamia" in M. Smith, eds. *The Social Construction of Ancient Cities*. Washington D. C.: Smithsonian Institute, pp. 156–183.
- Zohary, M. 1950. "The segetal plant communities of Palestine". Plant Ecology 2: 387-411.
- —— 1973. Geobotanical foundations of the Middle East. Stuttgart: Gustav Fischer Verlag.
- Zohary, D., M. Hopf and E. Weiss. 2012. Domestication of Plants in the Old World. Oxford: Oxford University Press.

Charlotte Diffey School of Archaeology University of Oxford 1 South Parks Road Oxford, Oxfordshire, OX1 3TG, UK Institut Català d'Arqueologia Clàssica (ICAC) Plaça d'en Rovellat Tarragona, s/n, 43003, Spain charlotte.diffey@arch.ox.ac.uk

Geoff Emberling Kelsey Museum University of Michigan 434 South State Street Ann Arbor, MI, 48109-1390, US geoffe@umich.edu Amy Bogaard School of Archaeology University of Oxford 1 South Parks Road Oxford, Oxfordshire, OX1 3TG, UK amy.bogaard@arch.ox.ac.uk

Michael Charles School of Archaeology University of Oxford 1 South Parks Road Oxford, Oxfordshire, OX1 3TG, UK michael.charles@arch.ox.ac.uk

"قص الهوامش": دليل جديد على الزراعة الحضرية في منتصف الألفية الثالثة قبل الميلاد. تل براك، سوريا

بقلم: شارلوت ديفي، وجيف إمبرلينج، وإيمي بوجارد، ومايكل تشارلز

خلاصة:

أدت أعمال التنقيب في مبنى إداري كبير في مدينة تل براك في شمال سوريا إلى استخلاص كمية كبيرة من الحبوب المتفحمة التي يعود تاريخها إلى منتصف الألفية الثالثة قبل الميلاد. يقدم هذا الاكتشاف الرائع لمحة نادرة عن طبيعة الزراعة في بلاد ما بين النهرين العليا خلال العصر البرونزي المبكر. وقد تمت دراسة المواد المستخلصة باستخدام مزيج من التحليل النباتي الأولى (دراسة التفاعلات السابقة بين الإنسان والنبات من خلال استعادة وتحليل بقايا النباتات القديمة)، وتحديد النظائر المستقرة للمحاصيل، وبيئة الأعشاب الوظيفية لتقديم رؤى جديدة حول استراتيجيات الزراعة في تل براك وكذلك للمساهمة في النقاش الأوسع بشأن التجارة واستيراد المحاصيل، وبيئة الأعشاب الوظيفية لتقديم رؤى جديدة حول استراتيجيات الزراعة في تل براك وكذلك للمساهمة في النقاش الأوسع بشأن التجارة واستيراد المحاصيل في هذه المنطقة. تكثيف اختيارات نظام المحاصيل المحددة أيضًا كيف تمكن مزار عو تل براك من تقليل المحاطر الإجمالية لفشل المحاصيل من خلال الإدارة الدقيقة للمياه، وهو عامل مهم للغاية في هذه المنطقة شبه القاحلة، مع ما يترتب على ذلك من آثار محتملة على الدراسة التحليلية للمناطق الحضرية الأخرى الواسعة في الشرق الأوسط وخارجه.