Radiocarbon, Vol 65, Nr 2, 2023, p 431–442

© The Author(s), 2023. Published by Cambridge University Press for the Arizona Board of Regents on behalf of the University of Arizona.

# RECONSTRUCTING HUMAN-ENVIRONMENTAL RELATIONSHIP IN THE SIBERIAN ARCTIC AND SUB-ARCTIC: A HOLOCENE OVERVIEW

Yaroslav V Kuzmin<sup>1</sup>\*

Sobolev Institute of Geology and Mineralogy, Siberian Branch of the Russian Academy of Sciences, Koptyug Ave. 3, Novosibirsk 630090, Russia

**ABSTRACT.** This paper examines patterns of human–environmental interactions across northern Asia during the Holocene, in order to summarize current knowledge and identify key areas for future research. To achieve these goals, currently available chronological, cultural, and paleoenvironmental datasets from the east Russian Arctic for the last 10,000 <sup>14</sup>C years were integrated. Study regions include the Taymyr Peninsula, Lena River basin (except its southern part), northeastern Siberia, and Kamchatka Peninsula. Several broad-scale correlations between climatic fluctuations and cultural responses (e.g., subsistence strategies and occupation densities) were identified; however, these are not straightforward. For example, the increase of occupations during the warm periods in the Early–Middle Holocene are notable while the most pronounced rises coincide with a cooling trend in the Late Holocene. This shows that the human–environmental relationships in the Holocene were not linear; more interdisciplinary research will be needed to construct higher resolution data for understanding prehistoric cultural responses to past environmental changes in the Asian Arctic.

KEYWORDS: eastern Russian Arctic, Holocene, human occupation, paleoenvironment, radiocarbon dating.

### INTRODUCTION

The human–environmental relationship in the Arctic is one of the key issues in modern studies of the anthropogenic impact on nature in this vulnerable part of the Earth. Not only the current situation but also patterns of this process in the past should be taken into account, in order to both protect archaeological sites in the Arctic (e.g., Hollesen et al. 2017) and to produce a reliable forecast of a possible negative influence of society on Arctic ecosystems in the future. The importance of studying the correspondence between natural and cultural changes was repeatedly highlighted (e.g., Renfrew 1990).

There is a growing body of literature on human–environment interaction in the Arctic (Pitul'ko and Pavlova 2016, 2020a, 2020b; Besprozvanny et al. 2017; Kuzmin 2017; Volokitin and Gribchenko 2017; Slobodin et al. 2017; Anderson et al. 2019a; Desjardins et al. 2020; Pavlova and Pitulko 2020). This is supplemented by research of early modern human DNA in the Arctic (Raghavan et al. 2014; Flegontov et al. 2019; Sikora et al. 2019; Ning et al. 2020; Kılınç et al. 2021). Although still scanty, these data provide important insights about the history of human populations that cannot be studied by other sciences like archaeology. The relationship between people and environment in hostile northern latitudes of Eurasia is important for a better understanding of human adaptations in the past.

This paper examines the main patterns of human–environmental interactions across northern Asia during the Holocene (the last 10,000 <sup>14</sup>C years, or last 11,500 calendar years). The goal is to summarize current knowledge and identify key areas for future research. It is based on previously published data (Kuzmin 2010; Pitul'ko and Pavlova 2016), with the addition of new information accumulated in the last ten years.

# MATERIAL AND METHODS

The most representative region for the purpose of this study is the Siberian Arctic where 150 archaeological sites and site clusters are known (Figure 1), with 435 radiocarbon ( $^{14}$ C) age

<sup>\*</sup>Corresponding author. Emails: kuzmin@fulbrightmail.org; kuzmin\_yv@igm.nsc.ru

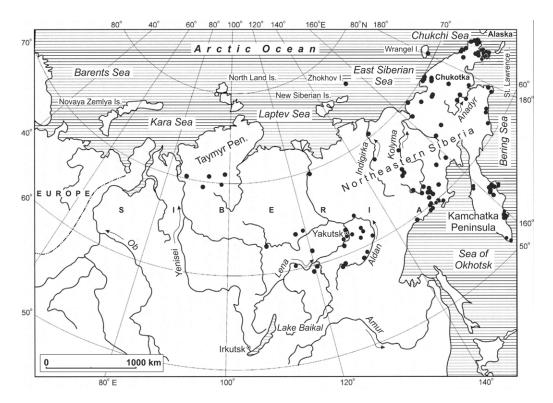


Figure 1 Location of <sup>14</sup>C-dated sites in Siberian Arctic and neighboring regions used in this study (after Pitul'ko and Pavlova 2016; modified).

determinations (Table S1). The arctic part of European Russia is still relatively poorly studied in this respect, and only a handful of <sup>14</sup>C dates exist for the prehistoric cultural complexes (e.g., Shumkin 1986); this is why it is currently impossible to conduct a numerical analysis of <sup>14</sup>C dates for this region. According to Williams (2012), several hundred <sup>14</sup>C values are necessary to perform an analysis of their frequencies for a relatively large territory.

Since the 1980s, the temporal distribution of <sup>14</sup>C dates is used as a proxy to understand the dynamics of ancient populations (Rick 1987; see review: Brown 2015). Currently, this approach is widely employed in different parts of the world (e.g., Bocquet-Appel et al. 2012; Chaput and Gajewski 2016; Crema et al. 2017; Seong and Kim 2022), including Siberia (Kuzmin and Keates 2005, 2013) and its Arctic territories (Kuzmin 2010; Pitul'ko and Pavlova 2016:126–136). The data on human population changes are often coupled with information on environmental fluctuations (e.g., Williams et al. 2015, 2018).

The main sources for this study are summary publications (Kuzmin 2010; Pitul'ko and Pavlova 2016), supplemented by new data (Khassanov and Savinetsky 2006; Alekseyev and Dyakonov 2009; Lebedintsev and Kuzmin 2010; Csonka 2014; Gusev 2014; Kuzmin and Dikova 2014; Pitulko and Pavlova 2015; Bravina et al. 2016; Pendea et al. 2017; Kuzmin et al. 2017). The area under consideration includes (from west to east): Taymyr Peninsula; the middle and lower reaches of the Lena River basin (including Aldan River basin); Northeastern Siberia; and Kamchatka Peninsula (Figure 1). All these parts of Siberia belong to Arctic and Sub-Arctic climatic zones (Suslov 1961; Shahgedanova 2002), with such typical features as a harsh

continental climate; thick permafrost; and tundra, forest tundra, and northern taiga (conifer forest) vegetation.

After critical evaluation of the existing dataset, the most reliable sites and <sup>14</sup>C values were selected (see Table S1). In order to do this, several checks were carried out. Outliers (i.e., values which are in discord with other <sup>14</sup>C dates and the stratigraphy) were deleted from the calculations. Most commonly, the outliers can be detected when <sup>14</sup>C values are distributed in stratigraphic order according to cultural layers. The ages from the strata lying above are sometimes older than the ones from below, or vice versa, and this is evidence of outliers. Post-depositional disturbances of original stratigraphy could be the cause for some of them. At some sites such as Ulakhan-Segelennyakh and Sumnagin 1 (see original data in Alexeyev and Dyakonov 2009), there are several reversals (i.e., outliers) in the <sup>14</sup>C sequences, and they were deleted from our records. The <sup>14</sup>C values with very large standard deviations (sigma, Greek letter " $\sigma$ "), usually more than  $\pm 250$  <sup>14</sup>C years, were excluded due to their extremely wide calendar interval which makes them essentially useless for analysis.

The <sup>14</sup>C dates run on marine-based organisms (marine mammals; dogs at maritime sites; and humans with a significant part of the diet from marine food) are also excluded, especially from records for the Zhokhov and Ekven sites (see Khassanov and Savinetsky 2006; Pitulko and Pavlova 2015). It is now clear that the reservoir age for marine-based substances in the Arctic (Sea of Okhotsk, Bering Sea, and seas of the Arctic Ocean) is quite high, with the *R* value up to 750–1100 years (see Dumond and Griffin 2002; Khassanov and Savinetsky 2006; Kuzmin et al. 2007; Yoneda et al. 2007; Khasanov et al. 2015, 2022; Reuther et al. 2021). It is therefore impossible to use <sup>14</sup>C values run on marine samples (or bones of humans who consumed significant amounts of aquatic food) to establish their true age.

Frequencies of "occupation episodes" (sensu Kuzmin and Keates 2005, 2013; Fiedel and Kuzmin 2007) were counted for the dataset (Table 1). Anderson et al. (2019a) followed this method in order to normalize <sup>14</sup>C records from each site. This approach is different from the simple distribution of <sup>14</sup>C values for a certain region, regardless of how many <sup>14</sup>C dates are obtained from the same cultural layer or site (e.g., Fitzhugh et al. 2016). When we have a large amount of <sup>14</sup>C values from a particular site, the frequency is biased because it shows more intensive occupation compared to another site for which we have either one or a few <sup>14</sup>C dates (see more details in Kuzmin and Keates 2005:775–777). Without normalization, the sites with a large number of <sup>14</sup>C values will distort the actual picture. An example of this is the Zhokhov site. There are currently 61 <sup>14</sup>C values run on wood, charcoal, plant remains, and bones of terrestrial animals (reindeer and elk/moose) (Pitulko and Pavlova 2015; see Table S1); however, they indicate only six occupation episodes of 7200–7400, 7400–7600, 7600–7800, 7800–8000, 8000–8200, and 8200–8400 BP. If one takes the numerous Zhokhov <sup>14</sup>C records at face value, it will severely distort the distribution based on normalized frequencies.

The average  $1\sigma$  value for 435 <sup>14</sup>C dates is 82.6 <sup>14</sup>C years (Table S1). Rounding it to 100 <sup>14</sup>C years, this results in a  $\pm 1\sigma$  interval equal to 200 <sup>14</sup>C years. The distribution of occupation episodes throughout the Holocene, divided by 200 <sup>14</sup>C year increments, is shown in Table 1 and Figure 2. Obviously, the overall picture is a function of the availability of material for analysis. Unfortunately, for some regions there is still a lack of significant amount of <sup>14</sup>C dates. Nevertheless, the relatively large amount of information (ca. 440 <sup>14</sup>C values) unavailable before makes this study useful for understanding general patterns.

<sup>14</sup> C dates (BP)	Occupations	<sup>14</sup> C dates (BP)	Occupations
0–200	3	5000-5200	4
200-400	11	5200-5400	7
400–600	11	5400-5600	3
600-800	10	5600-5800	
800-1000	6	5800-6000	2 3
1000-1200	9	6000-6200	2
1200-1400	14	6200-6400	3
1400-1600	8	6400–6600	3 2
1600-1800	18	6600-6800	1
1800-2000	19	6800-7000	3
2000-2200	14	7000-7200	3
2200-2400	12	7200-7400	1
2400-2600	10	7400-7600	5
2600-2800	7	7600-7800	4
2800-3000	19	7800-8000	2
3000-3200	15	8000-8200	2 5
3200-3400	9	8200-8400	5
3400-3600	4	8400-8600	3
3600-3800	4	8600-8800	4
3800-4000	7	8800-9000	5
4000-4200	9	9000-9200	1
4200-4400	6	9200-9400	0
4400-4600	4	9400-9600	1
4600-4800	5	9600–9800	1
4800–5000	3	9800-10,000	1
		Total	308

Table 1 The Holocene human occupation frequencies in Siberian Arctic and neighboring regions (at 200 <sup>14</sup>C years intervals; original data are in Table S1).

For the correlation of archaeological <sup>14</sup>C records and Holocene environmental changes in the Arctic the summary paleoclimatic curve for the Taymyr Peninsula was used (Figure 3; see Andreev and Klimanov 2000). Other paleoenvironmental proxies for the Siberian Arctic were also taken into account (see details in Kuzmin 2010; Pitul'ko and Pavlova 2016, 2020a, 2020b).

# **RESULTS AND DISCUSSION**

Using the frequency of "occupation episodes" approach, a distribution of <sup>14</sup>C dates through the Holocene for the Siberian Arctic and neighboring regions was generated (Figure 2). It has several maxima, most notably at 5200–5400, 4000–4200, 2800–3000, 1800–2000, 1600–1800, and 1200–1400 BP. Smaller increases can be observed at 8800–9000, 8200–8400, 8000–8200, and 7400–7600 BP. There are also clear minima at 7800–8000, 7200–7400, 6600–6800, 4800–5000, 3600–3800, 3400–3600, 2600–2800, 1400–1600, and 800–1000 BP. The <sup>14</sup>C dates younger than ca. 400 BP are excluded because of sampling bias; historical records show that we have much more sites after ca. 400 BP (roughly equal to a calendar interval of AD 1450–1610) due to

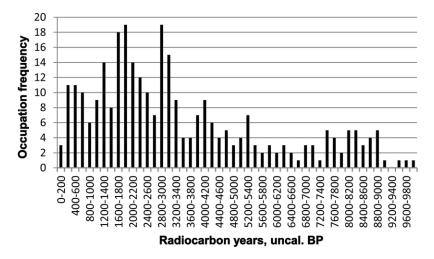


Figure 2 Human occupation frequencies for Siberian Arctic and neighboring regions in the Holocene (see Table 1).

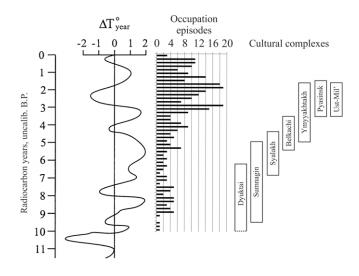


Figure 3 Relationship between climatic fluctuations, human occupations, and cultural changes in Siberian Arctic and neighboring regions in the Holocene (after Kuzmin 2010; Pitul'ko and Pavlova 2016; modified).

the increased pace of the Russian colonization of Siberia since the late AD 1500s (e.g., Wood 2011).

The overall trend in the Holocene for the Siberian Arctic is the slow increase of frequencies at 10,000-7400 BP; this is followed by a decrease at 7400–5400 BP, and a gradual increase from 5400 BP to 3400 BP. After that, there is a fast rise at 3400–3000 BP, following by a sharp drop at 2800–2600 BP, and a rise again at 2600–1600 BP, with a gradual decrease afterward (Figure 2). This is in general accord with a previous study by Kuzmin (2010). Small differences are most probably due to the larger dataset—ca. 300 <sup>14</sup>C dates and 237 episodes in Kuzmin (2010), and ca. 440 <sup>14</sup>C values and 308 occupations in the current study.

Using this study's dataset (see Table S1), one can try to connect fluctuations in occupation frequency with climatic and cultural changes. It is clear that the density of human occupation in the Arctic was related to climatic conditions and their short-term fluctuations. Krupnik (1993) showed that even small changes in ice cover conditions could have a devastating effect for the Eskimo tribes, and cause hunger, depopulation, and a shrinking of habitat. Nevertheless, in terms of the relationship between intensity of occupation and climatic fluctuations, in the case of the Siberian Arctic there is no straightforward correlation (Figure 3). For example, the increases of occupations during the warm period in the Early Holocene (ca. 8500–8000 BP) and the Middle Holocene (ca. 5500–5000 BP) are notable; however, the most pronounced rises in occupation frequency at 2800–3000 BP and 1600–2000 BP coincide with a cooling trend. The same is true with decreases in occupations: a relatively small number is detected in the warm Middle Holocene (or Climatic Optimum), ca. 7300–4500 BP.

The sampling bias caused by different factors, such as the sea level rise in the terminal Pleistocene and Early Holocene and submergence of early sites, and "invisibility" of sites belonging to nomadic populations, should be taken into account. Similar issues are reviewed by Brown (2015). When the Arctic Ocean's level was rising until the Holocene Climatic Optimum, ca. 5000–6000 BP (e.g., Lozhkin 2002; Gavrilov et al. 2006), enormous swathes of today's shelf were inundated, and some sites were destroyed and buried in marine deposits. Unfortunately, it is impossible to estimate how many of them existed prior to ca. 5000–6000 BP. As for the possible "invisibility" of sites, this is less probable when we have a large number of archaeological features (mainly long-term settlements and temporal camps) distributed on a large territory (Figure 1). In this case, the degree of "invisibility" should be more-or-less equal for the entire region under analysis, and this will not affect significantly the number of sites and <sup>14</sup>C dates.

An important observation can be made when we compare climatic oscillations and changes of cultural complexes (Figure 3). As stated previously, Pitul'ko and Pavlova (2016:133-134) found that there is a definite connection between natural and cultural phenomena in the Siberian Arctic, but their relationships are not of linear type (see also Powers and Jordan 1990). In general, replacements of cultural complexes coincide with the beginning of warm periods, and new cultural features arose during the cold periods and continued to exist in the following warm phase; these cycles were repeated several times throughout the Holocene (see Pitul'ko and Pavlova 2016). New data suggest that the Dyuktai Culture of the Upper Paleolithic terminates not at the Pleistocene/Holocene border, ca. 10,000 BP, as it was suggested previously (see Mochanov 2009), but continued to exist until the Middle Holocene, ca. 6200 BP, and in the late stages it overlaps with the Mesolithic Sumnagin Culture (Pitul'ko and Pavlova 2016; Ineshin and Tetenkin 2017) (Figure 3). The same pattern of coexistence is typical for cultural complexes of the Neolithic and Bronze Age in the Siberian Arctic. For example, it is quite possible that three major Neolithic cultural complexes-Syalakh, Belkachi, and Ymyyakhtakh-coexisted or at least overlapped chronologically (Pitul'ko and Pavlova 2016:131–132) (see Figure 3). The possible coexistence of the Late Neolithic Ymyyakhtakh complex and two Bronze Age complexes, Pyasinsk and Us-Mil', was also suggested (Pitul'ko and Pavlova 2016:123, their Fig. 51), although the number of <sup>14</sup>C dates for the latter complexes are small (Pitul'ko and Pavlova 2016:127).

The impact of reindeer domestication and change of settlement patterns in the Siberian Arctic can be provisionally accessed. Losey et al. (2021:220) have shown that the earliest manifestation of reindeer pastoralism known from the Yamal Peninsula of the West

Siberian Arctic, dates to ca. 2200 BP (or ca. 260 cal BC). It is not clear how the emergence of reindeer domestication is related to climatic changes (Losey et al. 2021:220–221); however, the same is true concerning the issue of settlement patterns that could have been affected by the new economy based on reindeer pastoralism (see also Anderson et al. 2019b).

The phenomenon of human presence in the High Arctic in the Mesolithic, ca. 8400–7800 BP, at the Zhokhov Island located at 76°N (Pitulko 2001, 2013), is a remarkable example of adaptation to a cold environment, even though the local climate at that time was warmer than now (Makeyev et al. 2003). The inhabitants of the Zhokhov site developed a highly efficient model of subsistence based on hunting reindeer and polar bear (Pitulko et al. 2015), and exploitation of scarce plant resources including collecting driftwood. These people were also a part of vast exchange network of valuable raw material—obsidian (Pitulko et al. 2019). In terms of the Zhokhov site's chronology, more than 90 <sup>14</sup>C dates were obtained on different materials from the culture-bearing stratum: driftwood; charcoal and charred wood; plant remains; bones, hair, and excrements of animals; and human bones (Pitulko and Pavlova 2015); 61 values run on terrestrial materials were selected (Table S1). Judging from the view of occupation episodes approach, the site existed mainly at ca. 8400–7800 BP, with a less intensive presence at ca. 7800–7400 BP. The most active habitation occurred at ca. 8200–7800 BP, with the main peak at ca. 8000–7800 BP.

The issue of maritime adaptation in the Siberian Arctic deserves a brief discussion. The earliest use of riverine resources, including anadromous fish (dog salmon), is known from the Kamchatka Peninsula at the Ushki 5 site (Layer 7), dated to ca. 10,800–11,100 BP and associated with the late Upper Paleolithic (e.g., Kuzmin 2009, 2021). This, however, cannot be accepted as evidence of a fully-fledged maritime adaptation. Some Mesolithic sites, dated to ca. 8400–8000 BP and located near today's seashore—such as Zhokhov and Naivan (the latter is situated in eastern Chukotka; see Gusev 2002; Kuzmin 2010:108)—have very little evidence for the procurement of marine mammals and other organisms. In this case, it is not possible to conclude that these sites represent the initial adaptation to a coastal type of environment (see also Kuzmin 2009).

The rise of maritime adaptation in coastal Siberian Arctic at ca. 3000 BP coincides with a cooling trend (Kuzmin 2010: 113; Pitul'ko and Pavlova 2016:133; see Figure 3). One of the earliest manifestations of this new type of human subsistence is the Chertov Ovrag ("Devil's Ravine") site on Wrangel Island, dated to ca. 3400–2900 BP (Gerasimov et al. 2006). Once again, it is possible that some early sites with evidence of maritime adaptation are now below sea level, but they currently cannot be discovered because of the absence of underwater archaeological studies in the Russian Arctic that would be extremely complicated and costly. Another important feature is the migration of Eskimo people to the easternmost coast of the Siberian Arctic at ca. 1200–900 BP corresponding to the Medieval Warm Period (which can also be called "Little Climatic Optimum"; see Pitul'ko and Pavlova 2016).

The appearance at ca. 3200–3000 BP of maritime resource exploitation also occurred in the neighboring Alaska region (e.g., Ackerman 1988, 1998; Dumond 1998; Yesner 1998; see also Britton et al. 2013; Tremayne and Brown 2017). On the Pacific coast of Alaska, the Ocean Bay tradition contains the evidence of early exploitation of marine resources (e.g., Clark 2001). This complex, however, never extended to the Siberian and North American Arctic. This is why the conservative estimate for the beginning of fully-fledged

maritime adaptation in Arctic Ocean coast of Alaska—3200–3000 BP—is more suitable for the purpose of this study. The latest analysis of the frequency of <sup>14</sup>C dates from Alaska (Anderson et al. 2019a) shows that marine resource procurement, which began at ca. 4100–3900 BP (see Tremayne 2015; Buonasera et al. 2015), was preceded by population growth; a similar pattern can be observed in the Siberian Arctic for pre-3200 BP times (Figure 2). The use of marine resources in Alaska significantly intensified after ca. 4000 BP (e.g., Tremayne 2018; Admiraal and Knecht 2019; Admiraal et al. 2020).

# CONCLUSIONS

Based on this updated dataset of human occupation of the Siberian Arctic and Sub-Arctic regions in the Holocene, analysis of the temporal distribution of <sup>14</sup>C dates combined into occupation episodes was carried out. It was found that the general trend was a slow increase of population size in the Early Holocene, ca. 10,000–7400 BP; a drop in the Middle Holocene, ca. 7400–5400 BP; and a gradual increase from ca. 5400 BP to modern times. It is likely that the most intensive occupation since ca. 3400 BP is related to the emergence of maritime adaptation in the Siberian Arctic. Correlation with the Holocene climatic fluctuations shows that the intensity of human presence is not directly related to a simplistic scheme "when it is warmer, people go to the north, and when it is colder, they retreat to the south." The relationship between humans and nature in the Holocene of the Siberian Arctic was complex, with ebbs and flows of human habitation not directly connected with environmental changes. It is clear that more work is needed to understand the main patterns of human–environment interaction in the Holocene Siberian Arctic and Sub-Arctic.

# ACKNOWLEDGMENTS

I am grateful to the International Arctic Science Committee for providing travel assistance to attend the Arctic Science Summit Week (ASSW), 31 March–7 April 2017, in Prague (Czech Republic), where an earlier version of this paper was presented at the Symposium "Long-Term Perspectives on Arctic Change: Implications for Archaeology, Palaeoenvironments and Cultural Heritage." Valuable comments by Dr. Vladimir V. Pitulko helped to clarify several issues related to this paper. I am also thankful to two anonymous reviewers for useful remarks and suggestions, and to Dr. Susan G. Keates for polishing the grammar. This study was supported by the State Assignment of the Sobolev Institute of Geology and Mineralogy, Siberian Branch of the Russian Academy of Sciences, with funding provided by the Ministry of Science and Higher Education of the Russian Federation.

#### SUPPLEMENTARY MATERIAL

To view supplementary material for this article (Table S1: Radiocarbon dates for archaeological sites in the Siberian Arctic and neighboring regions), please visit https://doi.org/10.1017/RDC.2023.9.

#### REFERENCES

- Ackerman RE. 1988. Settlements and sea mammal hunting in the Bering-Chukchi Sea region. Arctic Anthropology 25(1):52–79.
- Ackerman RE. 1998. Early maritime traditions in the Bering, Chukchi, and East Siberian seas. Arctic Anthropology 35(1):247–262.
- Admiraal M, Knecht R. 2019. Understanding the function of container technologies in prehistoric southwest Alaska. In: Jordan P, Gibbs K, editors. Ceramics in circumpolar prehistory: technology, lifeways and cuisine. Cambridge: Cambridge University Press. p. 104–127.

- Admiraal M, Lucquin A, von Tersch M, Craig OE, Jordan PD. 2020. The adoption of pottery on Kodiak Island: Insights from organic residue analysis. Quaternary International 554:128–142.
- Alexeyev AN, Dyakonov VM. 2009. Radiocarbon chronology of Neolithic and Bronze Age cultures in Yakutia. Archaeology, Ethnology & Anthropology of Eurasia 37/3:26–40.
- Anderson SL, Brown T, Junge J, Duelks J. 2019a. Demographic fluctuations and the emergence of arctic maritime adaptations. Journal of Anthropological Archaeology 56:101100.
- Anderson DG, Harrault L, Milek KB, Forbes BC, Kuoppamaa M, Plekhanov AV. 2019b. Animal domestication in the high Arctic: hunting and holding reindeer on the IAmal peninsula, northwest Siberia. Journal of Anthropological Archaeology 55:101079.
- Andreev AA, Klimanov VA. 2000. Quantitative Holocene climatic reconstruction from Arctic Russia. Journal of Paleolimnology 24(1):81–91.
- Besprozvanny EM, Kosintsev PA, Pogodin AA. 2017. North of West Siberia. In: Kotlyakov VM, Velichko AA, Vasil'ev SA, editors. Human colonization of the Arctic: the interaction between early migration and the paleoenvironment. London: Academic Press. p. 189–209.
- Bocquet-Appel JP, Naji S, Linden MV, Kozlowski J. 2012. Understanding the rates of expansion of the farming system in Europe. Journal of Archaeological Science 39(2):531–546.
- Bravina RI, D'iakonov VM, Bagashev AN, Razhev DI, Poshekhonova OE, Stetsenko SM, Alekseeva EA, Kuz'min YV, Hodgins GWL. 2016. Early Yakut burials of the fourteenth– seventeenth centuries. Anthropology & Archeology of Eurasia 55(3–4):232–268.
- Britton K, Knecht R, Nehlich O, Hillerdal C, Davis RS, Richards MP. 2013. Maritime adaptations and dietary variation in prehistoric western Alaska: Stable isotope analysis of permafrostpreserved human hair. American Journal of Physical Anthropology 151(3):448–461.
- Brown WA. 2015. Through a filter, darkly: population size estimation, systematic error, and random error in radiocarbon-supported demographic temporal frequency analysis. Journal of Archaeological Science 53:133–147.
- Buonasera TY, Tremayne AH, Darwent CM, Eerkens JW, Mason OK. 2015. Lipid biomarkers and compound specific δ<sup>13</sup>C analysis indicate early development of a dual-economic system for the Arctic Small Tool tradition in northern Alaska. Journal of Archaeological Science 61:129–138.
- Chaput MA, Gajewski K. 2016. Radiocarbon dates as estimates of ancient human population size. Anthropocene 15:3–12.
- Clark D. 2001. Ocean Bay. In: Peregrine PN, Ember M, editors. Encyclopedia of prehistory. Volume 2. Arctic and Subarctic. New York: Kluwer Academic/Plenum. p. 152–164.

- Csonka Y, editor. 2014. The Ekven settlement: Eskimo beginnings on the Asian shore of Bering Strait. Oxford: Archaeopress. 112 p.
- Crema ER, Bevan A, Shennan S. 2017. Spatio-temporal approaches to archaeological radiocarbon dates. Journal of Archaeological Science 87:1–9.
- Desjardins SPA, Jordan PD, Friesen TM, Timmermans M-L 2020. Editorial: Long-term perspectives on circumpolar social-ecological systems. Quaternary International 549:1–4.
- Dumond DE. 1998. Maritime adaptation on the northern Alaska Peninsula. Arctic Anthropology 35(1):187–203.
- Dumond DE, Griffin DG. 2002. Marine reservoir effect on radiocarbon ages in the eastern Bering Sea. Arctic 55(1):77–86.
- Fiedel SJ, Kuzmin YV. 2007. Radiocarbon date frequency as an index of intensity of Paleolithic occupation of Siberia: did humans react predictably to climate oscillations? Radiocarbon 49(2):741–756.
- Fitzhugh B, Gjesfjeld EW, Brown WA, Hudson MJ, Shaw JD. 2016. Resilience and the population history of the Kuril Islands, Northwest Pacific: a study in complex human ecodynamics. Quaternary International 419:165–193.
- Flegontov P, Altınışık NE, Changmai P, Rohland N, Mallick S, Adamski N, Bolnick DA, Broomandkhoshbacht N, Candilio F, Culleton BJ, et al. 2019. Palaeo-Eskimo genetic ancestry and the peopling of Chukotka and North America. Nature 570(7760):236–240.
- Gavrilov AV, Romanovskii NN, Hubberten H-W. 2006. Paleogeographic scenario of the postglacial transgression on the Laptev Sea shelf. Kriosfera Zemli 10(1):39–50. In Russian with English abstract.
- Gerasimov DV, Giria EY, Pitul'ko VV, Tikhonov AN. 2006. New materials for the interpretation of the Chertov Ovrag site on Wrangel Island. In: Dumond DE, Bland RL, editors. Archaeology in Northeast Asia: on the pathway to Bering Strait. Eugene, OR: Museum of Natural and Cultural History, University of Oregon. p. 203–206.
- Gusev SV. 2002. The Early Holocene site of Naivan: the earliest dated site in Chukotka. In: Dumond DE, Bland RL, editors. Archaeology in the Bering Strait region: research on two continents. Eugene, OR: Museum of Natural and Cultural History, University of Oregon. p. 111–126.
- Gusev SV. 2014. Raskopki peseleniya Unenen na vostochnoi Chukotke v 2007–2014 gg. (Excavations of the Unenen settlement on eastern Chukotka in 2007–2014). In: Fedorova NV, editor. Arkheologiya Arktiki. Vypusk 2. Yekaterinburg: Delovaya Pressa. p. 205–212. In Russian.
- Hollesen J, Matthiesen H, Elberling B. 2017. The impact of climate change on an archaeological site in the Arctic. Archaeometry 59(6): 1175–1189.

- Ineshin EM, Tetenkin AV. 2017. Humans and the environment in northern Baikal Siberia during the Late Pleistocene. Newcastle upon Tyne: Cambridge Scholars. 356 p.
- Khasanov BF, Fitzhugh B, Nakamura T, Okuno M, Hatfield V, Krylovich OA, Vasyukov D, West DL, Zendler E, Savinetsky AB. 2022. New data and synthesis of  $\Delta R$  estimates from the northern Pacific Ocean. Quaternary Research 108:150–160.
- Khasanov BF, Nakamura T, Okuno M, Gorlova EN, Krylovich OA, West DL, Hatfield V, Savinetsky AB. 2015. The marine radiocarbon reservoir effect on Adak Island (central Aleutian Islands), Alaska. Radiocarbon 57(5):955–964.
- Khassanov BF, Savinetsky AB. 2006. On the marine reservoir effect in the northern Bering Sea. In: Dumond DE, Bland RL, editors. Archaeology in Northeast Asia: on the pathway to Bering Strait. Eugene, OR: Museum of Natural and Cultural History, University of Oregon. p. 193–202.
- Kılınç GM, Kashuba N, Koptekin D, Bergfeldt N, Dönertaş HM, Rodriguez-Varela R, Shergin D, Ivanov G, Kichigin D, Pestereva K, Volkov D, Mandryka P, Kharinskii A, Tishkin A, Ineshin E, Kovychev E, Stepanov A, Dalén L, Günther T, Kırdök E, Jakobsson M, Somel M, Krzewińska M, Storå J, Götherström A. 2021. Human population dynamics and *Yersinia pestis* in ancient northeast Asia. Science Advances 7(2):eabc4587.
- Krupnik II. 1993. Arctic adaptations. Native whalers and reindeer herders of northern Eurasia. Hanover, NH & London: University Press of New England. 375 p.
- Kuzmin YV. 2009. Prehistoric maritime adaptation on the Pacific coast of Russia: results and problems of geoarchaeological research. North Pacific Prehistory 3:115–139.
- Kuzmin YV. 2010. Holocene radiocarbon-dated sites in Northeastern Siberia: issues of temporal frequency, reservoir age, and human-nature interaction. Arctic Anthropology 47(2):104–115.
- Kuzmin YV. 2017. Central Siberia (the Yenisey-Lena-Yana region). In: Kotlyakov VM, Velichko AA, Vasil'ev SA, editors. Human colonization of the Arctic: the interaction between early migration and the paleoenvironment. London: Academic Press. p. 211–237.
- Kuzmin YV. 2021. Comments on "Chronology and environmental context of the early prehistoric peopling of Kamchatka, the Russian North Far East", by I. Yu. Ponkratova, J. Chlachula, I. Clausen, Quaternary Science Reviews 252(2021):106702. Quaternary Science Reviews 266:106998.
- Kuzmin YV, Burr GS, Gorbunov SV, Rakov VA, Razjigaeva NG. 2007. A tale of two seas: reservoir age correction values  $(R, \Delta R)$  for the Sakhalin Island (Sea of Japan and Okhotsk

Sea). Nuclear Instruments and Methods in Physics Research B 259(1):460–462.

- Kuzmin YV, Dikova MA. 2014. Chronology of the Late Pleistocene archaeological sites in northeastern Siberia: the 2014 state-of-the-art. Rossiisky Arkheologichesky Ezhegodnik 4:8–22. In Russian with English abstract.
- Kuzmin YV, Keates SG. 2005. Dates are not just data: Paleolithic settlement patterns in Siberia derived from radiocarbon records. American Antiquity 70(4):773–789.
- Kuzmin YV, Keates SG. 2013. Dynamics of Siberian Paleolithic complexes (based on analysis of radiocarbon records): the 2012 state-of-the-art. Radiocarbon 55(2–3):1314–1321.
- Kuzmin YV, Kosintsev PA, Stepanov AD, Boeskorov GG, Cruz RJ. 2017. Chronology and faunal remains of the Khayrgas Cave (Eastern Siberia, Russia). Radiocarbon 59(2):575–582.
- Lebedintsev AI, Kuzmin YV. 2010. Radiouglerodnoe datirovanie arkheologicheskikh pamyatnikov severnogo Priokhotya (Dalny Vostok Rossii) (Radiocarbon dating of archaeological sites in northern Okhotsk Sea coast (Russian Far East)). In: Lebedintsev AI, editor. VI-e Dikovskie chteniya. Magadan: SVKNII DVO RAN. p. 116–120. In Russian.
- Losey RJ, Nomokonova T, Arzyutov DV, Gusev AV, Plekhanov AV, Fedorova NV, Anderson DG. 2021. Domestication as enskilment: harnessing reindeer in Arctic Siberia. Journal of Archaeological Method and Theory 28(1):197–231.
- Lozhkin AV. 2002. Granitsy Beringii v pozdnem pleistotsene i golotsene (The boundaries of Beringia in the Late Pleistocene and the Holocene). In: Simakov KV, editor. Chetvertichnaya paleogeogrfiya Beringii. Magadan: SVKNII DVO RAN. p. 4–12. In Russian.
- Makeyev VM, Ponomareva DP, Chernova GM, Pitulko VV, Solovyeva D.V. 2003. Vegetation and climate of the New Siberian Islands for past 15000 years. Arctic, Antarctic and Alpine Research 35(1):56–66.
- Mochanov YA. 2009. The earliest stages of settlement by people of Northeast Asia. Anchorage (AK): Shared Heritage Program. 286 p.
- Ning C, Fernandes D, Changmai P, Flegontova O, Yuncu E, Maier R, Altınışık NE, Kassian AS, Krause J, Lalueza-Fox C, et al. 2020. The genomic formation of First American ancestors in East and Northeast Asia. Preprint on bioRxiv site. doi:10.1101/2020.10.12.336628. Posted 12 October 2020; accessed 02 December 2022.
- Pavlova EY, Pitulko VV. 2020. Late Pleistocene and Early Holocene climate changes and human habitation in the Arctic western Beringia based on revision of palaeobotanical data. Quaternary International 549:5–25.

- Pendea IF, Ponomareva V, Bourgeois J, Zubrow EBW, Portnyagin M, Ponkratova I, Harmsen H, Korosec G. 2017. Late Glacial to Holocene paleoenvironmental change on the northwestern Pacific seaboard, Kamchatka Peninsula (Russia). Quaternary Science Reviews 157:14–28.
- Pitulko VV. 2001. Terminal Pleistocene/early Holocene occupation in northeast Asia and the Zhokhov assemblage. Quaternary Science Reviews 20(1–3):267–275.
- Pitulko VV. 2013. The Zhokhov Island site and ancient habitation in the Arctic. Burnaby, B.C. (Canada): Archaeology Press, Simon Fraser University. 202 p.
- Pitulko VV, Ivanova VV, Kasparov AK, Pavlova EY. 2015. Reconstructing prey selection, hunting strategy and seasonality of the Early Holocene frozen site in the Siberian High Arctic: a case study on the Zhokhov site faunal remains, De Long Islands. Environmental Archaeology 20(2):120–157.
- Pitulko VV, Kuzmin YV, Glascock MD, Pavlova EY, Grebennikov AV. 2019. 'They came from the ends of the earth': long-distance exchange of obsidian in the High Arctic during the Early Holocene. Antiquity 93(367):28–44.
- Pitulko VV, Pavlova EY. 2015. Radiocarbon dating of culture-bearing deposits of the Zhokhov site (New Siberia Archipelago, Siberian Arctic). Zapiski Instituta Istorii Materialnoi Kultury RAN 12:27–55. In Russian with English abstract.
- Pitul'ko VV, Pavlova EY. 2016. Geoarchaeology and radiocarbon chronology of Stone Age Northeast Asia. College Station (TX): Texas A&M University Press. 222 p.
- Pitulko VV, Pavlova EY. 2020a. Colonization of the Eurasian Arctic. In: Goldstein MI, DellaSala DA, editors. Encyclopedia of the world's biomes. Volume 2. Amsterdam: Elsevier. p. 374–391.
- Pitulko VV, Pavlova EY. 2020b. Colonization of the Arctic in the New World. In: Goldstein MI, DellaSala DA, editors. Encyclopedia of the world's biomes. Volume 2. Amsterdam: Elsevier. p. 392–408.
- Powers WR, Jordan RH. 1990. Human biogeography and climate change in Siberia and Arctic North America in the fourth and fifth millennia BP. Philosophical Transactions of the Royal Society of London A 330(1615):665–670.
- Raghavan M, DeGiorgio M, Albrechtsen A, Moltke I, Skoglund P, Korneliussen TS, Grønnow B, Appelt M, Gulløv HC, Friesen TM, et al. 2014. The genetic prehistory of the New World Arctic. Science 345(6200):1255832.
- Renfrew AC. 1990. Climate and Holocene culture change: some practical problems. Philosophical Transactions of the Royal Society of London A 330(1615):657–663.
- Reuther J, Shirar S, Mason O, Anderson SL, Coltrain JB, Freeburg A, Bowers P, Alix C, Darwent CM, Norman L. 2021. Marine reservoir effects in seal (Phocidae) bones in the northern Bering and

Chukchi Seas, northwestern Alaska. Radiocarbon 63(1):301–319.

- Rick JW. 1987. Dates as data: an examination of the Peruvian preceramic radiocarbon record. American Antiquity 52(1):55–73.
- Seong C, Kim J. 2022. Moving in and moving out: explaining final Pleistocene–Early Holocene hunter-gatherer population dynamics on the Korean Peninsula. Journal of Anthropological Archaeology 66:101407.
- Shahgedanova M, editor. 2002. The physical geography of northern Eurasia. Oxford: Oxford University Press. 571 p.
- Shumkin VY. 1986. The Mesolithic of the Kola Peninsula. Rossiiskaya Arkheologiya 2:15–33. In Russian with English abstracts.
- Sikora M, Pitulko VV, Sousa VC, Allentoft ME, Vinner L, Rasmussen S, Margaryan A, de Barros Damgaard P, de la Fuente C, Renaud G, et al. 2019. The population history of northeastern Siberia since the Pleistocene. Nature 570(7760):182–188.
- Slobodin SB, Anderson PM, Glushkova OY, Lozhkin AV. 2017. Western Beringia (Northeast Asia). In: Kotlyakov VM, Velichko AA, Vasil'ev SA, editors. Human colonization of the Arctic: The interaction between early migration and the paleoenvironment. London: Academic Press. p. 241–298.
- Suslov SP. 1961. Physical geography of Asiatic Russia. San Francisco & London: W.H. Freeman. 594 p.
- Tremayne AH. 2015. New evidence for the timing of Arctic Small Tool tradition coastal settlement in northwest Alaska. Alaska Journal of Anthropology 13(1):1–18.
- Tremayne AH. 2018. Marine resource intensification and the reorganization of lithic technologies during the Middle-Late Holocene in northwest Alaska. Journal of Island & Coastal Archaeology 13(4):457–473.
- Tremayne AH, Brown WA. 2017. Mid to late Holocene population trends, culture change and marine resource intensification in western Alaska. Arctic 70(4):366–380.
- Volokitin AV, Gribchenko YN. 2017. North of the East European Plain. In: Kotlyakov VM, Velichko AA, Vasil'ev SA, editors. Human colonization of the Arctic: the interaction between early migration and the paleoenvironment. London: Academic Press. p. 75–104.
- Williams AN. 2012. The use of summed radiocarbon probability distributions in archaeology: a review of methods. Journal of Archaeological Science 39(3):578–589.
- Williams AN, Ulm S, Sapienza T, Lewis S, Turney CSM. 2018. Sea-level change and demography during the last glacial termination and early Holocene across the Australian continent. Quaternary Science Reviews 182:144–154.

- Williams AN, Ulm S, Turney CSM, Rohde D, White G. 2015. Holocene demographic changes and the emergence of complex societies in prehistoric Australia. PLoS ONE 10(6):e0128661.
- Wood A. 2011. Russia's frozen frontier: a history of Siberia and the Russian Far East 1581–1991. London: Bloomsbury Academic. 272 p.
- Yesner DR. 1998. Origins and development of maritime adaptations in the Northwest Pacific

region of North America: a zooarchaeological perspective. Arctic Anthropology 35(1):204–222.

Yoneda M, Uno H, Shibata Y, Suzuki R, Kumamoto Y, Yoshida K, Sasaki T, Suzuki A, Kawahata H. 2007. Radiocarbon marine reservoir ages in the Western Pacific estimated by pre-bomb molluscan shells. Nuclear Instruments and Methods in Physics Research B 259(1):432–437.