# Food and Labour under Imperial Rule: Unravelling the Food Landscape of Transplanted Workers (*mitmaqkuna*) in the Inka Empire

# Di Hu , Víctor Felix Vásquez Sánchez , Teresa Esperanza Rosales Tham , Katherine L. Chiou , Rob Cuthrell & Kylie E. Quave

The Inka empire's expansion incorporated diverse cultural and ecological elements in microcosmic representations of their empire. Imperial practices included the resettlement of communities from various regions into labour enclaves near Inka ceremonial, administrative and economic hubs. This degree of imperial control might suggest a limitation on Inka subjects' freedom to integrate non-local food resources into their diets. Employing starch grain analysis from stone tools, we seek to identify the range of plant food sources and examine the extent to which the Inka imposed constraints on inter-community interactions and the exchange of comestibles. Focusing on a translocated labour force residing near the Inka provincial centre of Vilcashuamán, our findings reveal the consumption of a variety of edible plants originating from multiple, occasionally distant, ecological regions. The results indicate that, in contrast to the restrictions on trade of other commodities as recorded in ethnohistorical accounts and previous archaeological research, the exchange of edible plant species among the subjugated peoples may have been less regulated. This study demonstrates how food landscapes potentially served as loci of resistance to the Inka *empire's manipulative cosmopolitanism.* 

#### Introduction

The Inka elite celebrated the distinctive diversity of their subject peoples, but not in ways that could challenge their rule. For example, according to ethnohistorical sources, the Inka stipulated that their subject populations maintain distinctiveness by wearing clothing—especially headdresses—that communicated their ethnic origins. The enforcement of the dress code helped the Inka mitigate interethnic cooperation among their subject populations (Rowe 1982, 111). In Inka settlements, people from different ethnic groups were spatially separate and margina-lized (Acuto 2012; Acuto *et al.* 2012). The restriction

of traffic on Inka roads helped minimize interregional exchange not sponsored by the Inka (Murra 1980; Yacobaccio *et al.* 2002). According to Guaman Poma ([1615] 2004, 546), the Inka made travellers wear special badges to show that they had permission on the roads. Cieza de León ([1553] 1959, 127) mentioned that troops patrolled these roads, and that the storehouses of Vilcashuamán supplied maize and other provisions for these troops. Inka road construction focused on prestige and state actor mobility rather than enhancing inter-provincial trade: each new emperor built entirely new, wider roads instead of simply widening existing ones (Cieza de León [1553] 1959, 44). Horizontal social

*Cambridge Archaeological Journal* Page 1 of 20 © The Author(s), 2024. Published by Cambridge University Press on behalf of the McDonald Institute for Archaeological Research. This is an Open Access article, distributed under the terms of the Creative Commons Attribution licence (http://creativecommons.org/licenses/by/4.0/), which permits unrestricted re-use, distribution and reproduction, provided the original article is properly cited.

doi:10.1017/S0959774324000258 Received 20 Nov 2023; Accepted 12 Aug 2024; Revised 3 Jul 2024

linkages among local polities were discouraged as part of the Inka imperial agenda for control (Bray 1992).

Inka imperial-era resettlement policies, in which groups referred to as *mitmag* were migrated to serve in labour roles away from their home provinces, are an example of how the Inka remixed social landscapes for their own ends. The Inkas sponsored migration, often coerced, of up to a third of the total population in the Inka empire (D'Altroy 2005, 269; Rowe 1982, 111). Early colonial Spanish-Quechua dictionaries defined mitmaq, transcribed as 'mithma', 'mithima', or 'mitmac', as referring to people who resided away from their places of birth or ancestry (González Holguín [1608] 1952, 244; Santo Tomás 1560, 152). Those who perform *mit'a* corvée labour were referred to with different terms, such as 'mitacuni' (Santo Tomás 1560, 152), meaning to alternate in work, or 'mittayoc' (González Holguín 1952 [1608], 243), meaning one who takes turns. Unlike the mit'a, which involved non-resettled corvée labourers, mitmaqkuna (the plural for mitmaq) were permanently or semi-permanently resettled communities in part or in whole. By bringing together diverse peoples and resources to work for the state, the Inka were 'cosmopolitan' in a sense, but this cosmopolitanism was imposed from above (Alconini 2020). Previous archaeological investigations of mitmaqkuna have not often directly addressed the impact of Inka imperialism on the food landscapes of confirmed mitmaqkuna settlements (Alconini 2013; Bongers et al. 2020; Garrido & Morales 2020; Haun & Cock Carrasco 2010; Lara et al. 2023; Rossen et al. 2010; Spurling 1992; Turner 2021; Van Buren & Presta 2010), with the exception of Hunter and Huamán Mesía (2023). These labourers were transplanted from afar, and understanding how they remade their social landscapes in their new surroundingsthrough the lens of the plants they consumed-is crucial to understanding the effects and limits of Inka imperial social policy.

We examine Yanawilka, a settlement of transplanted labourers (*mitmaqkuna*) (73°59'21.27"W, 13° 37'35.13"S), near the Inka provincial capital of Vilcashuamán. The *mitmaqkuna* at Yanawilka probably saw all three Inka emperors in processions along the royal Inka road: Pachakuti, Thupa Inka and Wayna Qhapaq, as all three spent considerable time in Intihuatana-Pomacocha and the provincial capital of Vilcashuamán, major Inka centres only 1–2 hours' walk from Yanawilka (e.g. Betanzos 1996, 170; Cieza de León [1553] 1959, 126–7; Pachacuti Yamqui Salcamayhua [1613] 1879, 276). Radiocarbon dates from a Lucanas site, Pulapuco (Abraham 2010, 182), show that the Late Horizon began no later than 1470 CE in the Ayacucho region, and the earliest radiocarbon date at Yanawilka was in the 1430–1440s (485±15 bP) (Hu 2022; Hu & Shackley 2018). Both date ranges are consistent with Pachakuti being alive during Vilcashuaman's conquest and consolidation. Although Pachakuti was emperor during the conquest of Vilcashuamán, his sons Qhapaq Yupanki and Thupa Inka were in charge of the military operations. Qhapaq Yupanki died shortly after the conquest of Vilcashuamán, and Vilcashuamán became Thupa Inka's project of consolidation (Carabajal [1586] 1965; Toledo [1570] 1920, 118–22).

Once conquered, the Inkas transformed the town of Vilcashuamán into an important provincial centre and considered it the geographical centre of their empire (Calancha [1638] 1974, book 1, 224; Cieza de León 1984, first part, 252; Julien 1993, 225; Rowe 1946, 188; Sarmiento de Gamboa 2010, 175). This assessment is supported by a network analysis of Inka roads, which showed that Cuzco and Vilcashuamán enjoyed the highest relative centrality, and that Vilcashuamán had an even higher 'degree centrality' than Cuzco (Jenkins 2001, 665, 668). Because the original ethnic groups of Vilcashuamán put up fierce resistance against the Inka, the Inka depopulated all groups as punishment and for better consolidation of control; the exception was an ethnic group called the Tanquihua (Carabajal [1586] 1965, 219). The mitmagkuna of Vilcashuamán came from nearly a dozen different ethnic groups from all over the empire, and Vilcashuamán province was among those most affected by resettlement in the Inka empire (Salas 2002). According to early colonial land titles, Yanawilka belonged to the Condes ethnic group, who were resettled from elsewhere, probably from further south in the Condesuyo region (Hu & Shackley 2018).

The Andean region is known for its diversity of flora, organized vertically in ecological zones (Pulgar Vidal 1946). The range of plants consumed by the labourers, therefore, could indicate whether they could potentially grow all the foods themselves or if they had exchange relationships with other groups further afield. Through the identification of macrobotanical remains and starch grains on stone tools, we ask whether there were primarily local or distant plant foods processed at the site, which could indicate whether the residents were forging longdistance exchange relationships.

Previous research demonstrates that the Inka excluded transplanted labourers of Yanawilka from the Inka-style displays of cosmopolitan prestige (Hu & Quave 2020). The presence of plants originating from distant locales would indicate that they were nevertheless able to trade food items with other ethnic groups outside the purview of the Inka state. The Inka possibly provided the agricultural mitmagkuna of Yanawilka with plant foods, so care must be taken when distinguishing between Inka-provided foods and foods that arrived by other means. If the plant foods were not foods that the Inka are known to have stored and redistributed, such as quinoa, potatoes, maize and beans, then the probability that the foods arrived by exchange with other groups increases. Furthermore, given the agricultural base of Yanawilka's economy, the mitmagkuna there likely supplied the Inka with plant foods, and not the other way round.

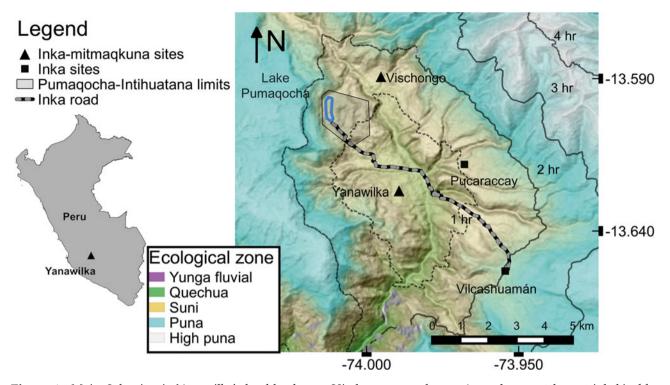
#### Inka cosmopolitanism

Yanawilka and other sites of resettlement were ethnically and culturally pluralistic communities. Scholars have long debated the normative goals of Inka social policies regarding cultural diversity (Kolata 2013, 236-8). Did the Inka aim to unify the cultural diversity in their empire or were they keen on preserving or creating cultural difference? The answer to this question raises important implications for the nature of Inka statecraft and cosmopolitanism. In this study, cosmopolitanism is understood in the broadest terms as openness to incorporating elements from other cultures into one's own culture (Webb 2015). The Inka brought together and remixed elements of their empire to project universal state power, in what could be called 'the cosmopolitanism of empire' (Douzinas 2007, 159). We propose that Inka cosmopolitanism, in contrast to modern connotations of 'cosmopolitanism', did not emphasize the cultural agency of the empire's subjects. Inka policies both encouraged cosmopolitanism and maintained cultural distinctions (Rowe 1982). The consensus among scholars is that Inka policies that had the effect of cultural unification or of maintaining/creating diversity were not part of a coherent political vision regarding cultural diversity. Rather, the policies were a reflection of the state's desire to maintain control in often precarious political contexts (Alconini 2020; Covey 2015; Garrido & Salazar 2017; Julien 1982; Morris 1982; Patterson 1993). Some take this line of reasoning further and argue that the Inka Empire was not as consolidated as we would expect, but rather functioned as a scaled-up version of the same kind of patron-client reciprocity present at the village or ethnic group scale (Morris 1982; Pease 1982; Rostworowski de Diez Canseco 1999).

Following this line of reasoning, Inka cosmopolitanism was a manifestation of the same kind of political theatre evident at the village level, but on a much larger and more formalized scale. By throwing the biggest feasts, collecting people and objects from the furthest realms, and redistributing luxury goods produced by specialists from exotic locales, for example, the Inka were able to project their power and discourage challenges to their rule. Such a strategy complemented the coercive methods of deploying threats and acts of violence (Ogburn 2012).

We conceptualize Inka cosmopolitanism as the manipulation and collection of pre-existing or state-sponsored cultural and ecological distinctiveness. The larger and more diverse 'collection' implies greater power needed to achieve it. A few examples illustrate how the Inka engineered such cosmopolitanism. Aucaypata, the principal plaza of the Inka capital of Qosqo (Cusco), for example, was covered with a half-metre of coastal sand from hundreds of kilometres away. The victory triumphs that occurred in Aucaypata projected the Inka's power over conquered peoples through the spectacle of the Inka walking over war booty, sacred deities of the conquered, and captured enemy leaders (Rostworowski de Diez Canseco 1999, 50). To illustrate our conceptualization of Inka-crafted cosmopolitanism, we briefly review three examples: (1) the institution of aqllakuna, chosen women who wove cloth and brewed chicha corn beer; (2) the sacrificial ceremony known as the ghapaq ucha; and (3) the mitmag programme of transplanting subjects from one area to another.

According to ethnohistorical documents, the aqllakuna were 'chosen women' taken as children from diverse subject communities by the Inka to weave textiles and brew chicha corn beer (Chacaltana-Cortez et al. 2024; Morris & Thompson 1985, 70; Morris et al. 2011). Guaman Poma ([1615] 2001, 298-300) and Bernabé Cobo ([1653] 1990, 172-4) said the aqllawasi [house of the chosen women] was where the aqllakuna were taught by the priestesses of the Sun, the mamakuna, to weave for the Sun and the Inka. These compounds were recorded by the earliest Spanish evewitnesses (Chacaltana-Cortez et al. 2024, 7). The agllawasi compound at the provincial centre of Huánuco Pampa was enclosed and access was highly controlled (Morris & Thompson 1985). The Inka gave aqllakuna to subject lords as wives, which demonstrated Inka generosity and created relationships of indebtedness to the Inka (Kolata 2013, 95). By collecting, maintaining the cultural distinctiveness of and then redistributing the agllakuna, the Inka demonstrated how they manipulated cosmopolitanism for their own ends;



**Figure 1.** Major Inka sites in Yanawilka's local landscape. Vischongo was a large mitmaqkuna settlement inhabited by the same ethnic group that inhabited Yanawilka. Pumaqocha-Intihuatana boundaries based on Huamaní Taboada (2005) and Santillana (2012). (Available at https://doi.org/10.6084/m9.figshare.24496642 under a CC-BY4.0 license.)

the *aqllakuna* themselves had little contact with the outside world and no choice in whom they married. Although an estimate of their proportion of the subject population is lacking, Gose (2000) argued that their demographic makeup in the empire was significant given that both major and minor settlements had structures that held women who prepared food and drink for state functions such as *mit'a* labour. A recent detailed historiographic analysis of how the *aqllakuna* were conceptualized from the early chroniclers to contemporary researchers can be found in Covey (2023).

The *qhapaq ucha*, translated as 'royal obligation', was a ritual of child sacrifice associated with the ascension of a new Inka emperor (Andrushko *et al.* 2011, 3; Besom 2009; Lau 2012, 87–8; Molina 2011, 77–82). According to Molina (2011), every village was required to send one or two children to the Inka. The children would then be dressed in finery, and boys and girls were paired up as if married. Starting from the main plaza of Cuzco, the children were paraded and then sent along straight paths to sacred places (*wakas*) and ultimately sacrificed when they reached those places, usually mountaintops on the outer limits of the empire. Archaeological examples are consistent with the ethnohistorical descriptions (e.g. Andrushko *et al.* 2011; Ceruti 2004;

Cockrell 2017; Reinhard 2005). Through the *qhapaq ucha*, the Inka demonstrated their power through the collection and manipulation of the diversity of their empire (Lau 2012).

The mitmag resettlement practice of the Inka affected the Andean social landscape more than any other state policy (D'Altroy 2014, 373). The Inka coercively transplanted people-called mitmagkuna-from their original homelands to bolster state security and economy (D'Altroy 1992; Garrido & Salazar 2017; Hu & Quave 2020; Rowe 1946, 269–70). According to ethnohistorical records, hardly a province or valley was without mitmagkuna settlements (Cieza de León [1553] 1959, 59; Cobo 1979, 191). The true proportion of the mitmagkuna population remains uncertain and requires further research. The Inka populated key political and ritual centers with diverse mitmagkuna groups to represent their dominion's diversity. For example, the Titicaca shrine had about 2000 mitmaqkuna from 42 ethnic groups (Rowe 1982, 109), and Vilcashuamán province was almost entirely populated by mitmagkuna from around a dozen groups (Salas 2002).

Although the Inka demonstrated power through assembling and manipulating the diverse elements of their empire, their hierarchical political system prevented their subjects from doing the same. Inka cosmopolitanism did not imply freedom of cultural exchange among their subjects; all political interaction among different groups was purportedly managed by the Inka (Hu & Quave 2020; 2021). Whether the hierarchical political structure imposed by the Inka also implied restricted autonomous economic exchange among groups, however, is unclear. By looking at the food landscapes of a *mitmaqkuna* settlement near the Inka provincial capital of Vilcashuamán, we can evaluate whether economic exchange with distant communities occurred.

Distant ecological zone foods are often assumed to be luxury, elite *haute cuisine* due to their rarity compared to local produce (Hastorf 2003). On the other hand, elite, prestigious cuisines in some contexts have a lower diversity than commoners' (Gumerman 1997) and imperial power can be associated with the agricultural intensification of just a few plant foods while relying less on wild species, such as with the Chimú (Cutright 2015; Masur et al. 2018). The Inka, for example, encouraged the agricultural intensification of maize and quinoa (Hastorf 1990; 1993; Hastorf & Johannessen 1993; Rossen et al. 2010). Rather than comparing elite and commoner cuisines, we examine the social implications of procuring non-local foods, focusing on horizontal economic linkages opposing top-down Inka control strategies. While commoners' diets could also diversify, such as with the procurement of local wild species to supplement lost agricultural surplus to the state or due to meagre rations (e.g. Franklin 2001), the procurement of non-local species, as in the case of Yanawilka, needs alternative explanations.

#### Landscape and settlement location of Yanawilka

Yanawilka is located approximately 3050-3090 metres above sea level on the boundary of the quechua and suni ecological zones (Cama Salazar & Paucarima Cerón 2005, 26-8; Pulgar Vidal 1946). Originally developed by Pulgar Vidal, the ecological zones' elevation ranges can vary from place to place in the Andes. Located in the fertile and warm Pomacocha/Vischongo valley, Yanawilka was situated within an hour's journey by foot to three major ecological zones: quechua (2400-3200 masl), suni (3200-3600 masl) and puna (3600-4300 masl) (Cama Salazar & Paucarima Cerón 2005). In the quechua zone, a wide variety of foods can be grown: maize (Zea mays L.), common bean (Phaseolus vulgaris L.), quinoa (Chenopodium quinoa Willd.), cañihua (Chenopodium pallidicaule Aellen), potato (Solanum


*tuberosum* L.), olluco (*Ullucus tuberosus* Loz), oca (*Oxalis tuberosa* Molina), mashwa (*Tropaeolum tuberosum* Ruíz & Pavón) and tarwi (*Lupinus mutabilis* Sweet) (Hastorf 1993). Sixteenth-century ethnohistorical documents described Vilcashuamán province, where Yanawilka was located, as fertile and mountainous with plentiful 'pasture, fruits and food' (Carabajal [1586] 1965).

Yanawilka was well integrated with other Inka and *mitmaqkuna* settlements due to its proximity to the royal Inka Road (Fig. 1). Yanawilka sat between two major Inka sites of Pumaqocha-Intihuatana (2.6 km to the periphery and 4.5 km to the palace on foot) and the provincial capital of Vilcashuamán (5.2 km on foot). Extensive storage structures called *qolqas* at Pumaqocha-Intihuatana and Vilcashuamán held food and other supplies (Santillana 2012).


# Methods

To assess whether the inhabitants of Yanawilka enjoyed plant foods from a variety of ecological zones or were restricted to the local quechua and suni zones, we utilized two complementary strategies aimed at the recovery of plant remains. The first was water flotation for the recovery of macrobotanical remains and the second was the recovery and identification of microbotanical remains (starch grains) from stone tools. Unfortunately, flotation yielded negligible identifiable macrobotanical remains (just one carbonized Chenopodium seed and a desiccated Prosopis pod), probably due to the highly alkaline conditions of the soil leading to carbon fragmentation (Braadbaart et al. 2009). Therefore, we focus on the microbotanical remains for this study. Four domestic structures at Yanawilka were excavated and all ground stone tools (n=9), flake tools (n=24)and blades (n=3) recovered were sampled for starch grains. Some flakes (n=8), angular debitage (n=4) and projectile points (n=5) were also sampled. We tested projectile points for starch grains because obsidian was scarce at Yanawilka, suggesting even broken points might have been used to process plant foods. All ground stone, flake tools and blades exhibited visible usewear (Fig. 2). Some flakes and angular debitage also exhibited visible usewear (Fig. 3). The analysed stone tools represent different aspects of food acquisition and preparation: hunting, cutting, grinding and possibly as eating implements. Agricultural implements such as hoes were also found at Yanawilka but were not analysed for starch grains.

We used two methods of starch grain recovery. In 2012, 31 stone tools from Yanawilka, especially ground stone and flake tools, were analysed for the



**Figure 2.** *Examples of ground stone, blade and flake tools with visible signs of usewear. (Available at https://doi.org/10. 6084/m9.figshare.24522136.v1 under a CC-BY4.0 license.)* 



**Figure 3.** *Examples of angular debitage and flakes with visible signs of usewear. (Available at https://doi.org/10.6084/m9. figshare.24529990.v1 under a CC-BY4.0 license.)* 

presence of phytoliths and starch grains using a spotcheck method. In 2014, we manually washed and sonicated 9 of the 31 stone tools analysed in 2012 and an additional 22 stone tools to recover starch grains. In total, 53 stone tools were analysed, and nine of those were analysed twice (Table 1). All starch grains were analysed by Victor Vásquez for identification. For the spot-check method, compressed air was used to clean the stone tools to eliminate any loose surface particulates that may be contaminates. A sterile pick was used to sample areas on the stone tools with sediments that could contain starch grains, especially the interstices. The resulting residues were then directly transferred onto a microscope slide that previously had a few drops of saline solution added to it. A solution of distilled water and glycerin was used to suspend the residues to slow drying and permit the easy manipulation of the position of the starch grains for identification purposes.

For the manual wash and sonication method, two samples ('A' from manual wash and 'B' from deflocculation/sonication) were collected from each tool. Obsidian tool samples were removed from packaging and rinsed with purified water (pH<sub>2</sub>O) to remove any loosely adhering dust from the exterior of the tool. Material washed away in this way was not retained. Obsidian tools were then placed in a 250 ml glass beaker, rinsed with pH<sub>2</sub>O and gently washed using a section of pipe cleaner. The purpose of using pipe cleaner was to avoid cross-contamination from re-use of non-disposable brushes. Material removed during the manual wash was retained in the 250 ml beaker. When the wash was complete, material removed during wash was transferred into a labelled 50 ml polypropylene centrifuge tube. Material removed through manual washing comprises the 'A' set samples.

'A' sample tubes were filled to 50 ml with pH<sub>2</sub>O and centrifuged at 3000 rpm for 3 minutes (Centra CL3 centrifuge, rotor #243) to concentrate the pellet. The supernatant was manually poured off, leaving c. 10 ml of supernatant in the bottom of each tube. Supernatant was not completely poured off to avoid disturbing the pellet. 'A' sample tubes were once again centrifuged at 3000 rpm for 3 minutes to re-concentrate the pellet, and a pipette was used to carefully remove supernatant, leaving approximately 1 ml of supernatant and the pellet in each tube. This material was mixed thoroughly with the pipette by impelling and expelling material repeatedly until a homogenous mixture was created. The pipette was then used to transfer this material into a 2 ml polypropylene microcentrifuge tube. About 1 ml of pH<sub>2</sub>O was added to the 50 ml 'A' sample tube and the pipette was used to rinse the remainder of extract from the tube by once again impelling and expelling material from the tube bottom and sides. This material was then transferred to the associated 2 ml centrifuge tube as well.

Two ml 'A' sample centrifuge tubes were centrifuged at 3000 rpm for 3 minutes in a swinging bucket rotor and a pipette was used to remove supernatant, leaving *c*. 0.1 ml of pH<sub>2</sub>O and the pellet in the bottom of each tube. Eight drops of glycerol were added to each 2 ml tube to create a mounting medium. A pipette was used to mix the glycerol and pH<sub>2</sub>O with the pellet by impelling and expelling material and scraping the sides and bottom of the tube. Two drops of

extract were transferred to a microscope slide, covered with a 24×30 mm cover slip, and sealed with acrylic.

After manual washing, obsidian tools were transferred into empty 50 ml centrifuge tubes ('B' sample tubes). A 2 per cent solution of sodium hexametaphosphate in  $pH_2O$  was added to each tube until tubes were filled to the 30 ml line. Tools were exposed to the deflocculant solution for 24 hours. Fifty ml tubes containing tools and deflocculant solution were placed in an ultrasonic bath (Baxter Model #C6450-11, 11-litre, 200 watt) and sonicated for one hour. Tools were then removed from 50 ml tubes, rinsed with  $pH_2O$  and transferred onto aluminium foil to dry.

'B' sample tubes were filled to 50 ml with  $pH_2O$ and centrifuged at 3000 rpm for 3 minutes to concentrate microbotanical extract into a pellet at the bottom of the tube. Supernatant was manually poured off leaving *c*. 10 ml of supernatant above the pellet in each tube. To rinse the remainder of sodium hexametaphosphate solution from 'B' sample tubes,  $pH_2O$  was added to each tube to the 50 ml mark. Tubes were once again centrifuged at 3000 rpm for 3 minutes and supernatant manually poured off leaving *c*. 10 ml of supernatant in the bottom of the tube.

'B' sample tubes were centrifuged again at 3000 rpm for 3 minutes to concentrate the pellet. Using a pipette, supernatant was carefully removed leaving c. 1 ml of supernatant and the pellet in the bottom of each 'B' sample tube. This material was mixed thoroughly with the pipette by impelling and expelling material repeatedly until a homogenous mixture was created. The pipette was then used to transfer this material into a 2 ml microcentrifuge tube. About 1 ml of pH<sub>2</sub>O was added to the 50 ml 'B' sample tube and the pipette was used to rinse the remainder of extract from the tube by once again impelling and expelling material from the tube bottom and sides. This material was then transferred to the associated 2 ml centrifuge tube as well. At this point in the procedure, the 2 ml polypropylene tubes contained all microbotanical extract recovered from obsidian tools during sonication.

Two ml centrifuge tubes were centrifuged at 3000 rpm for 3 minutes in a swinging bucket rotor and a pipette was used to remove supernatant, leaving *c*. 0.1 ml of pH<sub>2</sub>O and the pellet in the bottom of each tube. Eight drops of glycerol were added to each 2 ml tube to create a mounting medium. A pipette was used to mix the glycerol and pH<sub>2</sub>O with the pellet by impelling and expelling material and scraping the sides and bottom of the tube. Two drops of extract were transferred to a microscope slide, covered with a 24×30 mm cover slip, and sealed with acrylic.

# Di Hu et al.

| Flake tool         Flake tool         Blade         Mano         Mano         Flake tool         Mano         Flake tool         Flake tool         Flake tool         Blade         Mano         Flake tool         Blade         Blade         Blade         Blade         Mano   | Chert<br>Basalt<br>Andesite<br>Chert<br>Unidentified<br>Igneous<br>Chert<br>Quartz<br>Obsidian<br>Obsidian   | Spot check<br>Spot check  |
|---|--|---|
| Flake tool         Blade         Mano         Mano         Flake tool         Mano         Flake tool         Flake tool         Flake tool         Flake tool         Blade         Blade         Blade  | Andesite<br>Chert<br>Unidentified<br>Igneous<br>Chert<br>Quartz<br>Obsidian  | Spot check<br>Spot check<br>Spot check<br>Spot check<br>Spot check<br>Spot check<br>Spot check<br>Spot check  |
| Blade       Mano       Mano       Flake tool       Mano       Flake tool       Flake tool       Flake tool       Flake tool       Blade   | Chert<br>Unidentified<br>Igneous<br>Chert<br>Quartz<br>Obsidian  | Spot check<br>Spot check<br>Spot check<br>Spot check<br>Spot check<br>Spot check<br>Spot check  |
| Mano<br>Mano<br>Flake tool<br>Mano<br>Flake tool<br>Flake tool<br>Flake tool<br>Blade   | Unidentified<br>Igneous<br>Chert<br>Quartz<br>Obsidian   | Spot check<br>Spot check<br>Spot check<br>Spot check<br>Spot check<br>Spot check  |
| Mano<br>Flake tool<br>Mano<br>Flake tool<br>Flake tool<br>Flake tool<br>Blade   | Igneous<br>Chert<br>Quartz<br>Obsidian   | Spot check<br>Spot check<br>Spot check<br>Spot check  |
| Flake tool         Mano         Flake tool         Flake tool         Flake tool         Blade  | Chert<br>Quartz<br>Obsidian  | Spot check<br>Spot check<br>Spot check  |
| Mano<br>Flake tool<br>Flake tool<br>Flake tool<br>Blade   | Chert<br>Quartz<br>Obsidian  | Spot check<br>Spot check  |
| Flake tool<br>Flake tool<br>Flake tool<br>Blade   | Obsidian   | Spot check<br>Spot check  |
| Flake tool<br>Flake tool<br>Blade   |  | *   |
| Flake tool<br>Blade   | Obsidian   | · · ·   |
| Blade   |  | Both  |
|   | Obsidian   | Spot check  |
| Mano  | Chert  | Spot check  |
|   | Igneous  | Spot check  |
| Mano  | Igneous  | Spot check  |
| Flake tool  | Chert  | Spot check  |
| Flake tool  | Obsidian   | Both  |
| Flake tool  | Chert  | Spot check  |
| Mano  | Igneous  | Spot check  |
| Flake tool  | Obsidian   | Spot check  |
| Mano  | Unidentified   | Spot check  |
| Mano  | Igneous  | Spot check  |
| Flake tool  | Obsidian   | Both  |
| Flake tool  | Obsidian   | Both  |
| Flake tool  | Obsidian   | Both  |
|   |  | Spot check  |
|   |  | Spot check  |
|   |  | Both  |
|   |  | Spot check  |
|   |  | Manual wash/sonication  |
|   |  | Manual wash/sonication  |
|   |  | Manual wash/sonication  |
|   |  |   |
|   |  |   |
| <u> </u>  |  |   |
|   |  |   |
|   |  |   |
|   |  | Manual wash/sonication  |
|   |  | Manual wash/sonication  |
| FIAKE DOD   | Obsidian   | Manual wash/sonication  |
|   | Costatati  | Wanijaj Wash / sonication   |
|   | Flake tool         Flake         Flake <tr t<="" td=""><td>Flake toolIgneousManoAndesiteFlake toolObsidianFlake toolObsidianFlakeObsidianFlakeObsidianFlakeObsidianFlakeObsidianFlake toolObsidianFlake toolObsidianFlakeObsidianFlakeObsidianFlakeObsidianFlakeObsidianFlakeObsidianFlakeObsidianFlakeObsidianFlakeObsidianFlakeObsidianFlakeObsidianFlakeObsidianFlakeObsidian</td></tr> | Flake toolIgneousManoAndesiteFlake toolObsidianFlake toolObsidianFlakeObsidianFlakeObsidianFlakeObsidianFlakeObsidianFlake toolObsidianFlake toolObsidianFlakeObsidianFlakeObsidianFlakeObsidianFlakeObsidianFlakeObsidianFlakeObsidianFlakeObsidianFlakeObsidianFlakeObsidianFlakeObsidianFlakeObsidianFlakeObsidian |
| Flake toolIgneousManoAndesiteFlake toolObsidianFlake toolObsidianFlakeObsidianFlakeObsidianFlakeObsidianFlakeObsidianFlake toolObsidianFlake toolObsidianFlakeObsidianFlakeObsidianFlakeObsidianFlakeObsidianFlakeObsidianFlakeObsidianFlakeObsidianFlakeObsidianFlakeObsidianFlakeObsidianFlakeObsidianFlakeObsidian |  |   |

**Table 1.** Summary of the lithics analysed and method(s) used for each lithic. Photos are available at the Open Science Framework repository <a href="https://osf.io/c49xh/">https://osf.io/c49xh/</a>

Continued

| Lithic ID | Unit | Lithic type Raw material |          | Method                 |
|-----------|------|--------------------------|----------|------------------------|
| L44       | 3    | Flake tool               | Obsidian | Manual wash/sonication |
| L45       | 3    | Projectile point         | Obsidian | Manual wash/sonication |
| L46       | 3    | Projectile point         | Obsidian | Manual wash/sonication |
| L47       | 4    | Flake                    | Obsidian | Manual wash/sonication |
| L48       | 4    | Angular debitage         | Obsidian | Manual wash/sonication |
| L49       | 4    | Flake                    | Obsidian | Manual wash/sonication |
| L50       | 4    | Projectile point         | Obsidian | Manual wash/sonication |
| L51       | 4    | Flake tool               | Obsidian | Manual wash/sonication |
| L52       | 4    | Projectile point         | Obsidian | Manual wash/sonication |
| L53       | 4    | Flake                    | Obsidian | Manual wash/sonication |

Table 1. Continued

Control samples, consisting of empty beakers and tubes, were processed like other samples to assess laboratory contamination levels. Pipe cleaners were used to wash the interior of the empty 250 ml beakers. For sonication, pipe cleaners were placed in 50 ml tubes and sonicated to release any adhering microbotanical remains.

To identify the starch grains, the ARQUEOBIOS reference collection of modern edible plants, such as tubers, roots, cereals, beans and native fruits was used for comparison. The starch grains were identifiable because they conserved their form and superficial characteristics, and some still clearly exhibited the typical cross visible under polarized light. Once identified, the starch grains were measured with a measuring micron-level grid that was inserted inside the eyepiece. The starch grains were then photographed with a 12-megapixel SONY Cybershot digital camera for posterior analysis. (Starch grain photos are available at https://osf.io/c49xh.) Finally, the works of Guevara (1973), Reichert (1913), Loy (1990), Piperno (2006) and Torrence and Barton (2006) were used to confirm the identifications and give respective comments for each sample.

# Results

Edible plant remains from four Yanawilka structures showed unexpected diversity. Some starch grains might have arrived on the stone tools through ancient or modern contamination (via handling) rather than direct plant contact. Possibilities for the starch grains being present due to indirect contact with the plant are noted in the database (Column P, https://doi.org/10.6084/m9.figshare.24530401). Nevertheless, the possibility of modern contamination is minimal because no starch grains from Eurasian or African origin plants were recovered and care was made in the field to excavate with clean hands and handle *in situ* stone tools with plastic bags or gloves. The manual wash and sonication method also ensured that any loose accretions from possible modern contamination were washed away. The general concordance between the spot-check method and the manual wash/sonication method in the kinds of starch grains recovered bolster the confidence of the ancient nature of the starch grains analysed (Table 2). The manual wash/sonication method was better at recovering starch grains that were less numerous.


#### Starch grains recovered from 53 stone tools

The most common taxa were *Zea mays* (maize), *Solanum tuberosum* (potato) and *Manihot esculenta* (cassava). Both starch-grain recovery methods (spotchecking and manual wash/sonication) detected these taxa. Eight different taxa were identified (Fig. 4; Table 3). The manual wash yielded the most starch grains. The comparable presence of starch grains on projectile points, from the sonication method, showed that the obsidian projectile points

| Table 2.  | Presence/absence | of starch | grains | by | method | of |
|-----------|------------------|-----------|--------|----|--------|----|
| recovery. |                  |           |        |    |        |    |

| Starch grains<br>recovered only<br>through spot<br>check | Starch grains<br>recovered by<br>both methods | Starch grains<br>recovered only<br>through manual wash/<br>sonication |
|--|---|---|
| Oxalis tuberosa<br>(oca)                                 | Manihot esculenta<br>(cassava)                | cf. Lupinus sp.   |
|  | Phaseolus sp.                                 | Cucurbita cf. ficifolia   |
|  | Solanum<br>tuberosum                          | Marantaceae   |
|  | Zea mays                                      |   |

Di Hu et al.



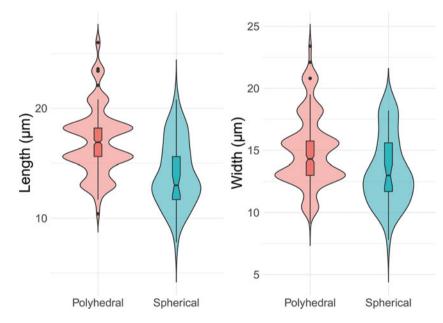
**Figure 4.** Examples of the different starch grains recovered and the tools they were recovered from. (Available at *https://doi.org/10.6084/m9.figshare.24530305.v1* under a CC-BY4.0 license.)

(both broken and intact) were probably used to process plant foods. The presence of starch grains on angular debitage and projectile points, even in the sonicated samples, demonstrates that all tool types should be sampled, not just the obvious flake tools and ground stone.

Morphometric analysis of Zea mays (maize) starch grains Morphometric analysis of the Zea mays starch grains was conducted to find evidence of (1) grinding and milling, (2) whether the maize came from homogeneous or heterogeneous populations and (3) which modern varieties of maize share the most affinity with the maize of Yanawilka. The maize starch grains were mainly polyhedral (295) and spherical (46), which accounted for 98.6 per cent of all maize starch-grain shapes (341/346). The majority of the polyhedral starch grains exhibit 'Y'-shaped fissures in the hilum consistent with milling and grinding (Zarrillo *et al.* 2008, 5008). This suggests that milling

| Таха                             | Only spot-o | checked | Only manual<br>wash/sonication |         | Both spot-checked and manual wash/sonication |         |  |
|----------------------------------|-------------|---------|--------------------------------|---------|--|---------|--|
| Marantaceae (arrowroot)          | 0/22 tools  | -       | 4/22 tools                     | 18.18%  | 1/9 tools                                    | 11.11%  |  |
| Cucurbita cf. ficifolia (squash) | 0/22 tools  | -       | 2/22 tools                     | 9.09%   | 3/9 tools                                    | 33.33%  |  |
| cf. Lupinus mutabilis (tarwi)    | 0/22 tools  | -       | 1/22 tools                     | 4.54%   | 0/9 tools                                    | -       |  |
| Manihot esculenta (cassava)      | 6/22 tools  | 27.27%  | 1/22 tools                     | 4.54%   | 3/9 tools                                    | 33.33%  |  |
| Oxalis tuberosa (oca)            | 1/22 tools  | 4.55%   | 0/22 tools                     | -       | 0/9 tools                                    | -       |  |
| Phaseolus sp. (bean)             | 0/22 tools  | -       | 1/22 tools                     | 4.54%   | 1/9 tools                                    | 11.11%  |  |
| Solanum tuberosum (potato)       | 13/22 tools | 59.09%  | 10/22 tools                    | 45.45%  | 2/9 tools                                    | 22.22%  |  |
| Zea mays (maize)                 | 5/22 tools  | 22.73%  | 22/22 tools                    | 100.00% | 9/9 tools                                    | 100.00% |  |
| Unidentified                     | 2/22 tools  | 9.09%   | 2/22 tools                     | 9.09%   | 3/9 tools                                    | 33.33%  |  |

Table 3. Ubiquity or percentage presence of starch grains from stone tools by method of recovery.



**Figure 5.** Combined box and violin plots of the lengths and widths of polyhedral and spherical starch grains; figure and R code. (Available at https://doi.org/10.6084/m9.figshare. 13726138 under a CC-BY4.0 license. Measurements available at https://doi. org/10.6084/m9.figshare.13726153 under a CC-BY4.0 license.)

and grinding maize were common practices at Yanawilka. The production of maize flour must have been very important in the daily life of the inhabitants of Yanawilka, and the flour may have been used in soups, stews, bread or possibly *sanco*. Sanco was maize dough about the size of an apple, generally reserved for special holidays (Garcilaso de la Vega 1989, 357).

Analysis of the dimensions (length and width) of the starch grains suggests that the maize came from a homogenous population (Fig. 5). Coefficients of variation of less than 20 per cent suggest a more homogenous population (Shennan 1988). The coefficients of variation for the polyhedral grains were 17.87 per cent for the length and 19.13 per cent for the width. For the spherical grains, they were 20.04 per cent for the length and 19.52 per cent for the width. The homogeneity of maize harvests suggests Yanawilka's inhabitants grew their own maize rather than trading. Located in a maize-growing zone, they could easily cultivate it locally. This homogeneity aligns with Yanawilka's residents being agricultural *mitmaqkuna*, producing food for themselves and nearby Inka settlements.

The existence of at least two varieties of maize, corresponding to polyhedral and spherical starch grains, at Yanawilka, may be related to the varieties described in early colonial chronicles and Quechua dictionaries: *culli sara* (dark maize), *missa sara* (maize of two colours), *miski sara* (sweet maize), *murucchu sara* (hard maize variety), *paraqay sara* (large-eared high yield variety, 'white, tender maize'), and *paru sara* (yellow maize) (Covey 2006; González Holguín [1608] 1952, 578, 273, 279, 252,

| Tool type           | Spot check        | Manual wash        | Sonication       |  |
|---------------------|-------------------|--------------------|------------------|--|
| Angular debitage    | N/A               | 4/4 tools (100%)   | 2/4 tools (50%)  |  |
| Blade               | 2/3 tools (67%)   | 1/1 tool (100%)    | 1/1 tool (100%)  |  |
| Flake               | N/A               | 8/8 tools (100%)   | 6/8 tools (75%)  |  |
| Flake tool          | 14/20 tools (70%) | 13/13 tools (100%) | 7/13 tools (54%) |  |
| Mano (ground stone) | 8/9 tools (89%)   | N/A                | N/A              |  |
| Projectile point    | N/A               | 5/5 tools (100%)   | 3/5 tools (60%)  |  |

**Table 4.** Presence/absence of starch grains recovered by tool type and method of recovery.

**Table 5.** Ecological zones exploited. Minimum distance from Yanawilka expressed in Euclidean (as the crow flies) distances. Elevation data of plants from Hastorf (1993); Perry (2007); Piperno & Pearsall (1998).

| Taxon                            | Elevation (masl) | Minimum distance to Yanawilka | Possibly locally grown? |
|----------------------------------|------------------|-------------------------------|-------------------------|
| Marantaceae (arrowroot)          | 0-1000           | 90 km                         | No                      |
| Cucurbita cf. ficifolia (squash) | 1000-3000        | 0 km                          | Yes                     |
| cf. Lupinus mutabilis (tarwi)    | 2800-3850        | 0 km                          | Yes                     |
| Manihot esculenta (cassava)      | 2000–2500        | 20 km                         | No                      |
| Oxalis tuberosa (oca)            | 2800-3800        | 0 km                          | Yes                     |
| Phaseolus sp. (bean)             | 50-3000          | 0 km                          | Yes                     |
| Solanum tuberosum (potato)       | 2500-4100        | 0 km                          | Yes                     |
| Zea mays (maize)                 | 0–4000           | 0 km                          | Yes                     |

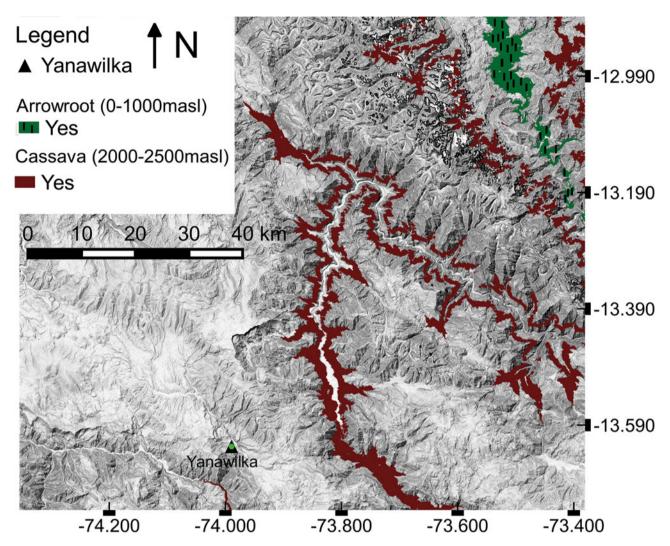
279, 279). The different varieties may have been associated with different preparation/storage practices, such as brewing *chicha* corn beer, long-term storage and transport, or eating fresh (Covey 2006, 224). Of the four primary varieties of maize that currently exist in the region of Ayacucho (Confite Morocho, Confite Puntiagudo, Kulli, Chullpi), only the Kulli variety has smooth endosperms and spherical starch grains. Kulli maize is sweet and dark-purple-coloured, and is used today to make the sweet non-alcoholic beverage *chicha morada*. At a minimum, *culli sara* (Kulli) and *murucchu sara* (Confite Morocho) were probably grown and consumed at Yanawilka.

#### Ecological zones exploited

Most of the foods could have been grown in the immediate vicinity of Yanawilka, with two important exceptions: cassava and arrowroot (Table 5). Although there are small patches of land at the upper limit of the cassava growing range 7.4 km away, these areas are not suitable because they are on the rocky riverbanks inside a steep canyon. A better candidate for the closest cassava-friendly area was 20 km to the east on foot. Using the r.walk function in QGIS/GRASS GIS, we calculated that a minimum of 5.9 hours was required to travel there. While it is possible to make a round trip from Yanawilka in less than a day, the rough terrain and the need to harvest and carry the tubers would be energetically inefficient. Arrowroot can only grow below 1000 m in elevation in tropical conditions (Perry 2007), and the nearest suitable area was about 90 km on foot to the northeast, with a calculated minimum travel time of about 26 hours (Fig. 6). The rough terrain and multiple river crossings likely extended the actual travel time. Arrowroot, transported as rhizomes or flour, had to come from a tropical area at least three days away. While Yanawilka's inhabitants grew most of their food, access to non-local foodstuffs indicates economic ties with other communities.

# Discussion and conclusions

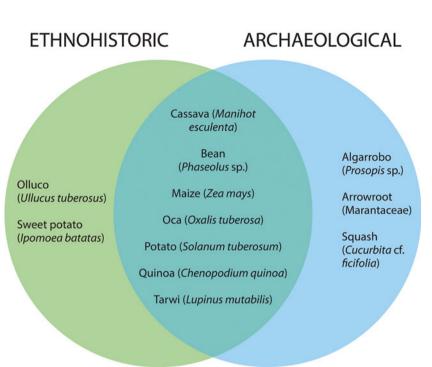
The inhabitants at Yanawilka had access to a diverse plant food diet. The most abundant starch grains indicate that maize, potatoes and cassava were important staples at Yanawilka. Morphometric analysis of maize starch grains also confirms that the inhabitants of Yanawilka most likely grew the bulk of their maize themselves. Of the staple foods at Yanawilka, only cassava was not grown locally and had to be transported from elsewhere. The other plant that was certainly transported to Yanawilka



**Figure 6.** Map of closest potential locations of arrowroot and cassava cultivation. (Available at https://doi.org/10.6084/ m9.figshare.13726141 under a CC-BY4.0 license.)

was arrowroot, which grows at much lower and more humid elevations, but its occasional presence on stone tools may indicate that it was not a staple, unlike the common appearance of cassava starch grains on tools. In the macrobotanical remains recovered from Yanawilka, algarrobo (Prosopis sp.) was present and also may have been non-local, because it generally grows in climates drier than at Yanawilka and at lower elevations (Capparelli 2007). The contemporary climate (warm and wet) is similar to the climate during Yanawilka's occupation (Thompson & Davis 2014). Whether the mitmagkuna at Yanawilka had *direct* trading relationships with those areas, however, is unclear, and the foods could have come by way of controlled Inka traffic on the royal Inka road. What is clear, however, is that plant-food networks did not become as restricted as obsidian exchange under Inka imperialism (Hu & Shackley 2018).

The diversity of plant foods at Yanawilka complicates ethnohistoric documents that stress imperial restriction of interregional traffic. First, the ethnohistoric record and the archaeological record were consistent with each other regarding plant foods consumed in the area shortly after Spanish conquest (Fig. 7). Because the foods were comparable before, during and after Inka rule (Abraham 2010; Handley *et al.* 2023), one cannot attribute the diversity to Inka imperial policies of control. Second, the existence and prevalence of foods that were not grown locally shows that the inhabitants of Yanawilka had trading relationships with other communities. This means that despite being uprooted from their homeland and moved to an



Di Hu et al.

**Figure 7.** Venn diagram of plant foods represented in the ethnohistorical record (Carabajal [1586] 1965) and the archaeological record, showing significant overlap between the two. (Available at https://doi.org/10.6084/ m9.figshare.13726147 under a CC-BY4.0 license.)

area of high state control, the *mitmaqkuna* of Yanawilka were able to establish food exchange with non-local communities. Arrowroot was also found in Late Intermediate Period (LIP) contexts in nearby sites to Yanawilka, showing that longdistance food-trade networks involving arrowroot were hard to disrupt even when political conflict and regional warfare were rife in the LIP (Handley *et al.* 2023).

Notably, the non-local foods, cassava and arrowroot, were not important staples of Inka imperialism (maize, potatoes and guinoa), as they were never listed in the chronicles as staples stored in Inka storehouses, nor did excavations of Inka storehouses reveal the presence of arrowroot and cassava (Chacaltana Cortez et al. 2010; Covey et al. 2016; D'Altroy & Hastorf 1984; Eeckhout 2012; Franco Jordán 1993; Morris 1967; 1986; Morris & Thompson 1985). The apparent lack of arrowroot and cassava in storehouses supports local procurement of these foods rather than redistribution from Inka storehouses. Flake tools were used to process both tubers, and because these two plants were not part of the tribute tax foods and foods stored in Inka *gollqas* [storehouses], they were probably foods grown to supplement the daily diet. The Inka storehouses of Vilcashuamán held coca, chargui (dried meat), wool, ají (chili), maize, fine clothing, arms, and probably potatoes (Cieza de León [1553] 1959, 127; Santillana 2012, 315). Although Eurasian plants and animals had already made their appearance in

the tribute lists (*tasas*) by the 1540s, indicating significant changes to agropastoral practices (Covey 2021), the complete absence of arrowroot and cassava from these lists further support the non-state staple status of these two plant foods (Block 2003).

Cassava, in particular, is known as an anti-state food, as it is not easily taxable because it can grow in remote, forested areas without the need of constant tending (Scott 2009, 190, 195, 206). The chronicler Betanzos noted that cassava, along with maize and squash, were the staples of the people of Antisuyu (eastern lowland jungles) (1996, 125), which is also where arrowroot could be grown. The consumption of cassava and arrowroot suggests that the inhabitants of Yanawilka were not isolated from distant communities. At Pulapulco, another Late Horizon site under Inka rule, there were also many plants that were not grown locally, such as gourd (e.g. Lagenaria siceraria [Molina] Standl., Cucurbita spp. L), guava (Psidium guajava L.), cotton (Gossypium barbadense L.), Haageocereus sp. Backeb., and the medicinal plant Equisetum sp. L. (Abraham 2010, 272). Likewise, at a Late Horizon settlement of agricultural labourers near Ollantaytambo, starch-grain evidence of nonlocal cassava was found (Hunter & Huamán Mésia 2023). The prevalence of non-local foods at Yanawilka, therefore, was more likely the norm for non-Inka domestic settlements than the exception. The exchange networks implied by the non-local foods demonstrate that the total control of interregional traffic and inter-community isolation emphasized by ethnohistoric documents was overstated. As such, food landscapes of the Inka Empire's subjects had the potential to be loci of resistance against Inka control.

Foodways can be both conservative and fluid, depending on political conditions (Cutright 2015). The mitmaqkuna of Yanawilka called themselves Condes, which suggests they were from Condesuvo, one of the four quarters of the Inka empire. One small obsidian artifact was from the Alca-3 source, in the Inka province of Condes (Julien 1991), and may have been carried by the mitmagkuna during their initial resettlement, because all other obsidian artifacts were from more local sources (Hu & Shackley 2018). The Inka province of Condes occupied the same range of ecological zones as the Inka province of Vilcashuamán, where Yanawilka is located. Thus, if the mitmagkuna of Yanawilka were indeed from the Inka province of Condes, that means their homeland was also far from the ecological zones conducive to arrowroot. Uncertainty remains over whether they were recreating their homeland's food exchange networks or plugging into new ones after resettlement. In either case, they had to recreate food networks that were undoubtedly disrupted by the mass resettlements in and out of the Inka province of Vilcashuamán.

When studying local community resilience under imperial control, the case of Yanawilka demonstrates that imperialism affects social landscapes (e.g. food, kinship, wealth commodities like obsidian) in different ways. Instead of assuming people make economic choices for efficiency, like supplementing caloric deficits, we should explore other reasons they form economic relationships with distant communities. Although we lack pre-resettlement data to frame foodways continuity as resistance, resistance can also be seen in the reality that food landscapes tend to be incompatible with imperial control. Food landscapes were generally harder to regulate in ancient empires than geographically circumscribed resources like obsidian. Because of the dispersed nature of food landscapes across and between ecozones of great expanse, the Inka would have struggled to control inter-community plant-food exchange. Such landscapes also functioned to undermine imperial goals of minimizing cross-group interaction and potential horizontal alliances. Thus, resilient food networks could serve as a locus of resistance against the dark side of imperial 'cosmopolitanism' that manufactured diversity to control the subject population better. Instead, the people of Yanawilka may have forged their own cosmopolitan foodways through their connections to distant neighbours.

#### Acknowledgements

The first author received funding from the Institute of International Studies-UC Berkelev (John L. Simpson Memorial Research Fellowship), the Fulbright-Hays Doctoral Dissertation Research Abroad Fellowship, the Wenner-Gren Foundation (Dissertation Fieldwork Grant #8265), the Archaeological Research Facility-Berkeley (Stahl Fund), and the Ford Foundation (Dissertation Fellowship). We would like to thank the Wenner-Gren Foundation, the Ford Foundation, Fulbright-Hays, and UC Berkeley for funding of the excavations and analyses. The Berkeley Archaeological Research Facility and the McCown Archaeobotany Laboratory provided space and specialized equipment. Yanawilka excavations were permitted by the Ministry of Culture-Peru (Resolución Directoral No 085-DGPC-VMPCIC/MC). The first author thanks Lic. Alicia Miranda A. and the communities of Pomacocha, Vischongo, and Vilcas Huamán for assistance in excavations. We are also greatly indebted to the anonymous reviewers who have greatly improved the quality of this manuscript.

# Availability of data and material

Figshare: https://figshare.com/projects/Food\_and\_ labor\_under\_imperial\_rule\_Unraveling\_the\_food\_landscape\_ of\_transplanted\_workers\_mitmaqkuna\_in\_the\_Inka\_Empire/ 98032

Open Science Framework: https://osf.io/c49xh/

Di Hu Department of Sociology and Anthropology James Madison University Harrisonburg, VA 22801 USA Email: hudx@jmu.edu

Víctor Felix Vásquez Sánchez Centro de Investigaciones Arqueobiológicas y Paleoecológicas Andinas Universidad Nacional de Trujillo PO Box 595, Trujillo Department of La Libertad Peru Email: vivasa2401@yahoo.com

> Teresa Esperanza Rosales Tham Laboratorio de Arqueobiología Facultad de Ciencias Sociales Universidad Nacional de Trujillo Trujillo Peru Email: teresa1905@hotmail.com

Katherine L. Chiou Department of Anthropology University of Alabama Tuscaloosa, AL 35401 USA Email: klchiou@ua.edu

Rob Cuthrell Department of Anthropology University of California, Berkeley Berkeley, CA 94720 USA Email: rcuthrell@berkeley.edu

Kylie E. Quave University Writing Program and Department of Anthropology George Washington University Washington, DC 20052 USA Email: kquave@email.gwu.edu

#### References

- Abraham, S., 2010. Provincial Life in the Inca Empire: Continuity and Change at Pulapuco, Peru. Doctoral dissertation, University of California, Santa Barbara.
- Acuto, F., 2012. Landscapes of inequality, spectacle, and control: Inka social order in provincial contexts. *Revista de Antropología* 25(1), 9–64.
- Acuto, F.A., A. Troncoso & A. Ferrari, 2012. Recognising strategies for conquered territories: a case study from the Inka North Calchaquí Valley. *Antiquity* 86, 1141–54.
- Alconini, S., 2013. El territorio kallawaya y el taller alfarero de milliraya: evaluación de la producción, distribución e intercambio interregional de la cerámica inka provincial [The territory of Kallawaya and the Milliraya pottery workshop: evaluation of the production, distribution, and interregional exchange of provincial Inka ceramics]. *Chungará (Arica)* 45(2), 277–92.
- Alconini, S., 2020. Inka provinces of the Kallawaya and Yampara: imperial power, regional political developments, and elite competition, in *Archaeologies of Empire: Local participants and imperial trajectories*, eds A.L. Boozer, B.S. Düring & B.J. Parker. Albuquerque (NM): University of New Mexico Press, 89–114.
- Andrushko, V.A., M.R. Buzon, A.M. Gibaja, G.F. McEwan, A. Simonetti & R.A. Creaser, 2011. Investigating a child sacrifice event from the Inca heartland. *Journal* of Archaeological Science 38, 323–33.
- Besom, T., 2009. *Of Summits and Sacrifice: An ethnohistoric study of Inka religious practices.* Austin (TX): University of Texas Press.

- Betanzos, J. de, 1996. *Narrative of the Incas*. Austin (TX): University of Texas Press.
- Block, D., 2003. Four decades of 'Visitas de Indios', an annotated bibliography, in Los Andes: Cincuenta años después (1953–2003): Homenaje a John Murra [The Andes: fifty years later (1953–2003): Tribute to John Murra], eds A.M. Lorandi, C. Salazar-Soler & N. Wachtel. Lima: Pontificia Universidad Católica del Perú, 15–52.
- Bongers, J.L., N. Nakatsuka, C. O'Shea, T.K. Harper, H. Tantaleán, C. Stanish & L. Fehren-Schmitz, 2020. Integration of ancient DNA with transdisciplinary dataset finds strong support for Inca resettlement in the south Peruvian coast. *Proceedings of the National Academy of Sciences* 117(31), 18359–68.
- Braadbaart, F., I. Poole & A.A. van Brussel, 2009. Preservation potential of charcoal in alkaline environments: an experimental approach and implications for the archaeological record. *Journal of Archaeological Science* 36(8), 1672–9.
- Bray, T.L., 1992. Archaeological survey in northern highland Ecuador: Inca imperialism and the Pais Caranqui. *World Archaeology* 24(2), 218–33.
- Calancha, A. de la, [1638] 1974. *Crónica Moralizada d[e] Antonio d[e] La Calancha* (Crónicas del Perú 4–9.) Lima: Universidad Nacional Mayor de San Marcos.
- Cama Salazar, M. & J. Paucarima Cerón, 2005. Análisis Territorial de Vilcashuamán: Campaña 2004 [Territorial analysis of Vilcashuamán: 2004 campaign]. Lima: Instituto Nacional de Cultura.
- Capparelli, A., 2007. El algarrobo blanco y negro-Prosopis chilensis (Mol.) Stuntz y P. flexuosa DS, Fabaceae-en la vida cotidiana de los habitantes del NOA: subproductos alimenticios [The white and black algarrobo tree — *Prosopis chilensis* (Mol.) Stuntz and *P. flexuosa* D.S., Fabaceae — in the daily life of the inhabitants of northwestern Argentina: food by-products]. *Kurtziana* 33(1), 1–19.
- Carabajal, P. de, [1586] 1965. Descripción fecha de la provincia de Vilcas Guaman por el illustre Señor Don Pedro de Carabajal, corregidor y justicia mayor della, ante Xpristobal de Gamboa, escribano de su juzgado, en el año de 1586 [Description of the province of Vilcas Guaman by the illustrious Sir Don Pedro de Carabajal, corregidor and chief justice of the same, before Cristobal de Gamboa, court scribe, in the year 1586], in *Relaciones Geográficas de Indias*, eds M. Jiménez de la Espada & J.U. Martínez Carreras. (Biblioteca de Autores Españoles 183.) Madrid: Real Academia Española, 205–19.
- Ceruti, C., 2004. Human bodies as objects of dedication at Inca mountain shrines (north-western Argentina). *World Archaeology* 36(1), 103–22.
- Chacaltana Cortez, S.C., C. Dayton & M. Barrionuevo, 2010. Coastal and highland storage systems of the Colesuyo, South Central Andes, in *Comparative Perspectives on the* Archaeology of Coastal South America, eds R.E. Cutright, E. López-Hurtado & A.J. Martín. Pittsburgh (PA):

Center for Comparative Archaeology, Department of Anthropology, 147-68.

- Chacaltana-Cortez, S., D. Mogrovejo & R.A. Moralejo, 2024. Un imperio en movimiento: género, movilidad femenina y acllas en el Tahuantinsuyo (1400–1532 d. C.) [An empire in motion: gender, female mobility, and acllas in the Tahuantinsuyo (1400–1532 AD)]. Antipoda: Revista de Antropología y Arqueología 55, 3–33.
- Cieza de León, P. de, [1553] 1959. *The Incas* (trans. H. de Onis). Norman (OK): University of Oklahoma Press.
- Cieza de León, P. de, 1984. *Crónica Del Perú* [Chronicle of Peru]. Lima: Fondo Editorial de la Pontificia Universidad Católica del Perú, Academia Nacional de la Historia.
- Cobo, B., 1979. History of the Inca Empire: An Account of the Indians' Customs and Their Origin, Together with a Treatise on Inca Legends, History, and Social Institutions. Austin (TX): University of Texas Press.
- Cobo, B., [1653] 1990. Inca Religion and Customs. Austin (TX): University of Texas Press.
- Cockrell, A.B., 2017. *Capac Hucha as an Inca Assemblage*. The Met's Heilbrunn Timeline of Art History 2017. https://www.metmuseum.org/toah/hd/capa/ hd\_capa.htm
- Covey, R.A., 2006. *How the Incas Built Their Heartland: State formation and the innovation of imperial strategies in the Sacred Valley, Peru.* Ann Arbor (MI): University of Michigan Press.
- Covey, R.A., 2021. Imperial appetites and altered states: the Spanish transformation of the Inca heartland, in Andean Foodways: Pre-Columbian, colonial, and contemporary food and culture, ed. J.E. Staller. Cham: Springer International, 311–35.
- Covey, R.A., 2023. Inca religious women in the male imagination. *Hispanic American Historical Review* 103(3), 391–421.
- Covey, R.A., K.E. Quave & C.E. Covey, 2016. Inka storage systems in the imperial heartland (Cuzco, Peru): risk management, economic growth, and political economy, in *Storage in Ancient Complex Societies*, eds L.R. Manzanilla & R. Rothman. New York: Routledge, 167–88.
- Cutright, R.E., 2015. Eating empire in the Jequetepeque: a local view of Chimú expansion on the north coast of Peru. *Latin American Antiquity* 26(1), 64–86.
- D'Altroy, T.N., 1992. Provincial Power in the Inka Empire. Washington (DC): Smithsonian Institution Press.
- D'Altroy, T., 2005. Remaking the social landscape: colonization in the Inka empire, in *The Archaeology of Colonial Encounters*, ed. G. Stein. Albuquerque (NM): SAR Press, 263–95.
- D'Altroy, T.N., 2014. *The Incas* (2nd edn). Chichester: Wiley Blackwell.
- D'Altroy, T.N. & C.A. Hastorf, 1984. The distribution and contents of Inca state storehouses in the Xauxa region of Peru. *American Antiquity* 49(2), 334–49.

- Douzinas, C., 2007. Human Rights and Empire: The political philosophy of cosmopolitanism. London: Routledge-Cavendish.
- Eeckhout, P., 2012. Inca storage and accounting facilities at Pachacamac. *Andean Past* 10(12), 213–39.
- Franco Jordán, R., 1993. Excavaciones En La Piramide Con Rampa N°2, Pachacamac [Excavations at Pyramid with Ramp No. 2, Pachacamac]. *Licenciatura* thesis, Universidad Nacional Mayor de San Marcos.
- Franklin, M., 2001. The archaeological and symbolic dimensions of soul food: race, culture, and Afro-Virginian identity, in *Race and the Archaeology of Identity*, ed. C.E. Orser. Salt Lake City (UT): University of Utah Press, 88–107.
- Garcilaso de la Vega, I., 1989. *Royal Commentaries of the Incas, and General History of Peru.* Austin (TX): University of Texas Press.
- Garrido, F. & C. Morales, 2020. Using oxygen 18 isotope to problematize the presence of resettled laborers in the far provinces of the Inca empire. *PLoS ONE* 15(8), e0237532.
- Garrido, F. & D. Salazar, 2017. Imperial expansion and local agency: a case study of labor organization under Inca rule. *American Anthropologist* 119, 631–44.
- González Holguín, D., [1608] 1952. Vocabulario De La Lengua General De Todo El Peru Llamada Lengua Quichua O Del Inca (nueva ed.). Lima: Impr. Santa Maria.
- Gose, P., 2000. The state as a chosen woman: brideservice and the feeding of tributaries in the Inka empire. *American Anthropologist* 102(1), 84–97.
- Guaman Poma, [1615] 2004. The Guaman Poma Website: Felipe Guaman Poma de Ayala: *El primer nueva corónica y buen gobierno*, 1615/1616, ed. R.Adorno. https://poma.kb.dk/permalink/2006/poma/info/ en/frontpage.htm
- Guevara, H., 1973. Morfología de granos de almidón de raíces y tubérculos alimenticios más comunes [Morphology of starch grains from the most common edible roots and tubers]. *Rebiol* 2(2), 145–53.
- Gumerman, G., 1997. Food and complex societies. *Journal of* Archaeological Method and Theory 4(2), 105–39.
- Handley, J., N. Branch, F.M. Meddens, M. Simmonds & J. Iriarte, 2023. Pre-Hispanic terrace agricultural practices and long-distance transfer of plant taxa in the southern-central Peruvian Andes revealed by phytolith and pollen analysis. *Vegetation History and Archaeobotany* 33(3), 375–91.
- Hastorf, C.A., 1990. The effect of the Inka state on Sausa agricultural production and crop consumption. *American Antiquity* 55(2), 262–90.
- Hastorf, C.A., 1993. Agriculture and the Onset of Political Inequality Before the Inka. Cambridge: Cambridge University Press.
- Hastorf, C.A., 2003. Andean luxury foods: special food for the ancestors, deities and the élite. *Antiquity* 77, 545–54.

- Hastorf, C.A. & S. Johannessen, 1993. Pre-Hispanic political change and the role of maize in the central Andes of Peru. *American Anthropologist* 95(1), 115–38.
- Haun, S.J. & G.A. Cock Carrasco, 2010. A bioarchaeological approach to the search for mitmaqkuna, in *Distant Provinces in the Inka Empire: Toward a deeper understanding of Inka imperialism,* eds M.A. Malpass & S. Alconini. Iowa City (IA): University of Iowa Press, 193–220.
- Hu, D., 2022. The Fabric of Resistance: Textile workshops and the rise of rebellious landscapes in colonial Peru. Tuscaloosa (AL): University of Alabama Press.
- Hu, D. & K.E. Quave, 2020. Prosperity and prestige: archaeological realities of unfree laborers under Inka imperialism. *Journal of Anthropological Archaeology* 59, 101201.
- Hu, D. & K. Quave, 2021. Indigenous Persistence in the Face of Imperialism: Andean case studies, in *The Routledge Handbook of the Archaeology of Indigenous-Colonial Interaction in the Americas*, eds. L.M. Panich & S.L. Gonzalez. London: Routledge, 246–60.
- Hu, D. & M.S. Shackley, 2018. ED-XRF analysis of obsidian artifacts from Yanawilka, a settlement of transplanted laborers (mitmaqkuna), and implications for Inca imperialism. *Journal of Archaeological Science: Reports* 18, 213–21.
- Huamaní Taboada, M., 2005. Establecimiento Inka en Pumaqocha [Inka establishment in Pumaqocha]. Trabajo de Investigación para optar el título de Licenciatura en Arqueología, Universidad Nacional de San Cristóbal de Huamanga.
- Hunter, R.A. & L. Huamán Mesía, 2023. Plant use and peasant politics under Inka and Spanish rule at Ollantaytambo, Peru. *Journal of Anthropological Archaeology* 71, 101529.
- Jenkins, D., 2001. A network analysis of Inka roads, administrative centers, and storage facilities. *Ethnohistory* 48(4), 655–87.
- Julien, C.J., 1982. Inca decimal administration in the Lake Titicaca region, in *The Inca and Aztec States*, 1400–1800: Anthropology and history, eds G.A. Collier, R. Rosaldo & J.D. Wirth. New York: Academic Press, 119–51.
- Julien, C.J., 1991. Condesuyo: The political division of territory under Inca and Spanish rule. (BAS 19.) Bonn: Bonner Amerikanistische Studien.
- Julien, C.J., 1993. Finding a fit: archaeology and ethnohistory of the Incas, in *Provincial Inca*, ed. M.A. Malpass. Iowa City (IA): University of Iowa Press, 177–233.
- Kolata, A.L., 2013. *Ancient Inca*. Cambridge/New York: Cambridge University Press.
- Lara, C., G. Ramón & T.L. Bray, 2023. Inca mitmaqkuna, chaînes opératoires, and pottery production in the northern Andes. *Latin American Antiquity*. https://doi.org/10.1017/laq.2023.39
- Lau, G.F., 2012. Ancient Alterity in the Andes: A recognition of others. Oxford: Taylor & Francis.

- Loy, T.H., 1990. Prehistoric organic residues: recent advances in identification, dating and their antiquity, in Archaeometry '90: Proceedings of the 27th International Symposium on Archaeometry, Heidelberg, eds W. Wagner & A. Pernicka. Basel: Springer Verlag, 645–56.
- Masur, L.J., J.-F. Millaire & M. Blake, 2018. Peanuts and power in the Andes: the social archaeology of plant remains from the Virú Valley, Peru. *Journal of Ethnobiology* 38(4), 589–609.
- Molina, C. de, 2011. Account of the Fables and Rites of the Incas. Austin (TX): University of Texas Press.
- Morris, C., 1967. Storage in Tawantinsuyu. PhD dissertation, University of Chicago.
- Morris, C., 1982. The infrastructure of Inka control in the Peruvian central highlands, in *The Inca and Aztec States*, 1400–1800: Anthropology and history, eds G.A. Collier, R. Rosaldo & J.D. Wirth. New York: Academic Press, 153–71.
- Morris, C., 1986. Storage, supply, and redistribution in the economy of the Inka state, in *Anthropological History* of *Andean Polities*, eds J. Revel, J.V. Murra & N. Wachtel. Cambridge: Cambridge University Press, 59–68.
- Morris, C., R.A. Covey & P.H. Stein, 2011. *The Huánuco Pampa Archaeological Project. Volume 1, The Plaza and Palace Complex.* (Anthropological papers of the American Museum of Natural History 96.) New York: American Museum of Natural History.
- Morris, C. & D.E. Thompson, 1985. *Huánuco Pampa, an Inca City and Its Hinterland*. London: Thames & Hudson.
- Murra, J.V., 1980. *The Economic Organization of the Inka State*. Greenwich (CT): JAI Press.
- Ogburn, D.E., 2012. Overstating, downplaying, and denying Indigenous conquest warfare in Pre-Hispanic empires of the Andes, in *The Ethics of Anthropology* and Amerindian Research: Reporting on environmental degradation and warfare, eds R.J. Chacon & R.G. Mendoza. New York: Springer, 269–87.
- Pachacuti Yamqui Salcamayhua, J. de S.C., 1879. *Tres Relaciones de Antigüedades Peruanas*. Madrid: Impr. de M. Tello.
- Patterson, T.C., 1993. The Inca empire and its subject peoples, in *The Indian in Latin American History; Resistance, resilience, and acculturation*, ed. J.E. Kicza. Wilmington (DE): Scholarly Resources, 1–20.
- Pease, F., 1982. The formation of Tawantinsuyu: mechanisms of colonization and relationships with ethnic groups, in *The Inca and Aztec States*, 1400–1800: *Anthropology and history*, eds G.A. Collier, R. Rosaldo & J.D. Wirth. New York: Academic Press, 173–98.
- Perry, L., 2007. Starch remains, preservation biases, and plant histories: an example from highland Peru, in *Rethinking Agriculture: Archaeological and ethnoarchaeological perspectives*, eds T.P. Denham, I. José & L. Vrydaghs. Walnut Creek (CA): Left Coast Press, 241–55.

- Piperno, D.R., 2006. Identifying manioc (*Manihot esculenta* Crantz) and other crops in pre-Columbian tropical America through starch grain analysis: a case study from central Panama, in *Documenting Domestication*. *New genetic and archaeological paradigms*, eds M.A. Zeder, D.G. Bradley, E. Emshwiller & B.D. Smith. Berkeley (CA): University of California Press, 46–67.
- Piperno, D.R. & D.M. Pearsall, 1998. *The Origins of Agriculture in the Lowland Neotropics*. San Diego (CA): Academic Press.
- Pulgar Vidal, J., 1946. *Historia y Geografía Del Perú: Las ocho regiones naturales del Perú* [History and geography of Peru: the eight natural regions of Peru]. Lima: Universidad Nacional Mayor de San Marcos.
- Reichert, E.T., 1913. The Differentiation and Specificity of Starches in Relation to Genera, Species, etc: Stereochemistry applied to protoplasmic processes and products, and as a strictly scientific basis for the classification of plants and animals. Washington (DC): Carnegie Institution of Washington.
- Reinhard, J., 2005. *The Ice Maiden: Inca mummies, mountain gods, and sacred sites in the Andes*. Washington (DC): National Geographic Society.
- Rossen, J., M.T. Planella & R. Stehberg, 2010. Archaeobotany of Cerro del Inga, Chile, at the southern Inka frontier, in *Distant Provinces in the Inka Empire: Toward a deeper understanding of Inka imperialism*, eds M.A. Malpass & S. Alconini. Iowa City (IA): University of Iowa Press, 14–43.
- Rostworowski de Diez Canseco, M., 1999. *History of the Inca Realm.* Cambridge: Cambridge University Press.
- Rowe, J.H., 1946. Inca culture at the time of the Spanish conquest, in *Handbook of South American Indians*, ed. J.H. Steward. Washington (DC): Smithsonian Institution Press, 183–330.
- Rowe, J.H., 1982. Inca policies and institutions relating to the cultural unification of the empire, in *The Inca and Aztec States*, 1400–1800: *Anthropology and history*, eds G.A. Collier, R. Rosaldo & J.D. Wirth. New York: Academic Press, 93–118.
- Salas, M., 2002. Advenedizos y traspuestos: los mitmaquna o mitimaes de Vilcashuamán en su tránsito de los tiempos del Inka al de los 'Señores de los mares' [Foreigners and transplanted: The mitmaquna or mitimaes of Vilcashuamán from the times of the Inka to the 'lords of the seas']. *Boletín de Arqueología PUCP* 6, 57–78.
- Santillana, J.I., 2012. *Paisaje Sagrado e Ideología Inca: Vilcas Huaman* [Sacred landscape and Inca ideology: Vilcas Huaman]. Lima: Fondo Editorial de la Pontificia Universidad Católica del Perú.
- Santo Tomás, D. de, 1560. Lexicon, o Vocabulario de la Lengua General del Peru: Domingo de Santo Tomás, 1499–1570 [Lexicon, or vocabulary of the general language of Peru: Domingo de Santo Tomás, 1499–1570]. https://archive.org/details/lexiconovocabula00domi
- Sarmiento de Gamboa, P., 2010. *History of the Incas*. Farnham/Burlington: Ashgate.

- Scott, J.C., 2009. The Art of Not Being Governed: An anarchist history of upland Southeast Asia. New Haven (CT): Yale University Press.
- Shennan, S., 1988. *Quantifying Archaeology*. Edinburgh: Edinburgh University Press.
- Spurling, G.E., 1992. The Organization of Craft Production in the Inca State: The Potters and Weavers of Milliraya. Doctoral dissertation, Cornell University.
- Thompson, L.G. & M.E. Davis, 2014. An 1800-year ice core history of climate and environment in the Andes of Southern Peru and its relationship with highland/ lowland cultural oscillations, in *Inca Sacred Space: Landscape, site and symbol in the Andes,* eds F. Meddens, K. Willis, C. McEwan & N. Branch. London: Archetype Publications, 261–8.
- Toledo, F. de, [1570] 1920. *Informaciones Sobre El Antiguo Perú:* (*Crónicas de* 1533 *a* 1575) [Reports on ancient Peru]. Lima: Sanmartí.
- Torrence, R. & H. Barton, 2006. *Ancient Starch Research*. Walnut Creek (CA): Left Coast Press.
- Turner, B.L., 2021. Residential mobility in the Inka sacred valley: oxygen, strontium, and lead isotopic analysis at Patallaqta, Peru. *Journal of Archaeological Science: Reports* 37, 102930.
- Van Buren, M. & A.M. Presta, 2010. The organization of Inka silver production in Porco, Bolivia, in *Distant Provinces in the Inka Empire: Toward a deeper understanding of Inka imperialism,* eds M.A. Malpass & S. Alconini. Iowa City (IA): University of Iowa Press, 173–92.
- Webb, A.K., 2015. *Deep Cosmopolis: Rethinking world politics and globalisation*. New York: Routledge.
- Yacobaccio, H.D., P. Escola, M. Lazzari & F.X. Pereyra, 2002. Long-distance obsidian traffic in Northwestern Argentina, in *Geochemical Evidence for Long Distance Exchange*, ed. M.D. Glascock. Westport (CT): Bergin & Garvey, 167–203.
- Zarrillo, S., D.M. Pearsall, J.S. Raymond, M.A. Tisdale & D.J. Quon, 2008. Directly dated starch residues document early formative maize (*Zea mays L.*) in tropical Ecuador. *Proceedings of the National Academy of Sciences* 105(13), 5006–11.

#### Author biographies

*Di Hu* is an assistant professor of Anthropology at James Madison University. Using a variety of methods, she investigates how landscape constrains and provides opportunities for collective action, such as the rise of states, coordinated rebellions and the emergence of new group identities in South America.

*Víctor Felix Vásquez Sánchez* is a biologist, with postgraduate studies in Plant Biotechnology (MSc) and a doctorate in Genetics and Cellular Biology (PhD) with specializations in Bioarchaeology (Zooarchaeology, Archaeobotany, Stable Isotopes, and Ancient DNA). He leads the Andean Archaeobiological and Paleoecological Research Center (ARQUEOBIOS) and is the director of the *ARCHAEOBIOS* journal.

*Teresa Esperanza Rosales Tham* holds a master's degree in Archaeology at the Pontifical Catholic University of Peru and a PhD in Prehistory at the Autonomous University of Madrid, Spain. She specializes in preparing comparative collections, zooarchaeology, paleoethnobotany, starch grains, anthracology, stable isotopes and ancient DNA (Chimú maize).

*Katherine L. Chiou* is an archaeologist/paleoethnobotanist and an Assistant Professor at the University of Alabama, focusing on Andean archaeology, foodways, plant domestication, data visualization and GIS, and responsible conduct of research. A graduate of UC Berkeley (MA/PhD), she directs the Ancient People and Plants Laboratory.

**Rob Cuthrell** is a paleoethnobotanist with a PhD from UC Berkeley, with research interests that include California palaeoethnobotany; microbotanical analysis including phytolith, starch grain, and micro charcoal research; morphometric analysis of biological and cultural archaeological remains; statistical and quantitative methods in archaeology; and geophysical/remote sensing techniques.

*Kylie E. Quave* is an assistant professor of writing and of anthropology at the George Washington University. Research interests include responses to imperialism and colonialism in eleventh–seventeenth century Cusco, Peru, the histories of museum collections from the ancient Andes, and the impacts of inclusive teaching strategies in archaeology and biological anthropology.