Project Gallery



Locating al-Qadisiyyah: mapping Iraq's most famous early Islamic conquest site

William M. Deadman^{1,*}, Jaafar Jotheri², Kristen Hopper¹, Rajwan Almayali², Ahmed A. al-Luhaibi³ & Anthea Crane⁴

The Battle of al-Qadisiyyah (c. AD 637/8) was a crucial victory by the Arab Muslims over the forces of the Sasanian Empire during the early Islamic conquests. Analysis of satellite imagery of south-west Iraq has now revealed the likely location of this important historic battle.

Keywords: Mesopotamia, Sasanian, al-Qadisiyyah, KH9 Hexagon imagery, remote sensing

Introduction

The Darb Zubaydah (DZ) is a Hajj pilgrimage road stretching from Kufa in Iraq to Mecca in Saudi Arabia (Al-Rashid 1977; Peterson 1994). As part of the 'Endangered Archaeology in the Middle East and North Africa' project (EAMENA), a remote sensing survey of the Iraqi section of this tentative World Heritage Site was carried out. Two previously unlocated DZ waystations, al-Qadisiyyah and al-'Udhayb, were identified during this survey (Figure 1). These historic sites are best known from texts describing one of the most famous battles of the early Islamic conquests.

Historical context

In AD 636/637 the Arab Muslims and the Sasanian Empire fought a battle between the fertile Mesopotamian floodplain and the desert. It proved decisive for the Islamic conquest of Mesopotamia, Persia and beyond, and thus holds huge cultural significance in the Arab world. There is a rich body of historical

Received: 7 June 2024; Revised: 2 August 2024; Accepted: 7 August 2024

© The Author(s), 2024. Published by Cambridge University Press on behalf of Antiquity Publications Ltd. This is an Open Access article, distributed under the terms of the Creative Commons Attribution licence (https://creativecommons.org/licenses/by/4.0/), which permits unrestricted re-use, distribution, and reproduction in any medium, provided the original work is properly cited.

¹ Department of Archaeology, Durham University, UK

² Department of Archaeology, University of Al-Qadisiyah, Al Diwaniyah, Iraq

³ State Board of Antiquities and Heritage, Baghdad, Iraq

⁴ Institute of Archaeology, University College London, UK

^{*} Author for correspondence ■ william.deadman@durham.ac.uk

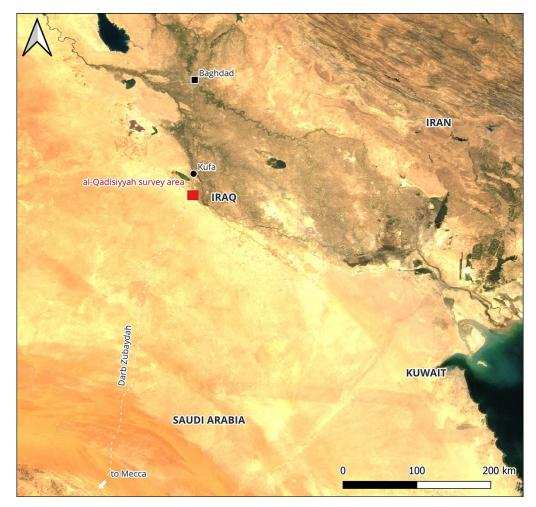


Figure 1. Location of the al-Qadisiyyah survey area in south-western Iraq (MODIS imagery courtesy of NASA, figure by W.M Deadman).

sources relevant to the Battle of al-Qadisiyyah (Yusuf 1945; Lewental 2011), but six pieces of evidence are key to locating it (Table 1).

al-Qadisiyyah survey

The DZ survey was carried out using Google Earth and Bing Maps aerial imagery. Systematic examination of the area between the last known DZ waystation and Kufa revealed a 10km double 'wall' feature (possibly a canal) linking a square fortress on the desert fringe and a large settlement associated with a linear fortification system on the edge of the floodplain (Figure 2). Following this discovery, high-resolution KH9 Hexagon satellite imagery of

© The Author(s), 2024. Published by Cambridge University Press on behalf of Antiquity Publications Ltd

Locating al-Qadisiyyah

Table 1. References in historical texts to the location of al-Qadisiyyah and their comparison with evidence from the DZ survey.

Paraphrased text	Text source	Archaeological evidence
al-Qadisiyyah is a large settlement, 15 miles from Kufa	Ibn Batuttah – fourteenth century AD (Mackintosh-Smith 2012: 57–58)	Tell Ain al-Hasan is 28km (14–16 Arabic miles) from Kufa
al-'Udhayb is a former Persian military outpost at the edge of the desert, 24 miles from the next DZ waystation	Ibn Khordadbeh – ninth century AD, Ibn Ja'far – tenth century AD (de Goeje 1889: 122–23, 183)	The military outpost is 42km (21–25 Arabic miles) from the next DZ waystation
al-Qadisiyyah and al-'Udhayb are connected by a six-mile double-wall		A 10km (5–6 Arabic miles) double 'wall' links the settlement and the outpost
Both sides of this wall are cultivated	Ibn Rustah – tenth century AD (de Goeje 1892: 175)	Field systems are visible on both sides of the 'wall'
al-Qadisiyyah lies south of a body of water, between a moat/canal and a bridged stream	al-Tabari – tenth century AD (Friedmann 1992: 23–25, 89)	Tell Ain al-Hasan is south-east of the Najaf Sea, between a substantial trench and a palaeochannel of the Euphrates
The battle took place between 1) the moat/canal and a walled site/fortress, and 2) the stream		This corresponds to a well-defined area of approximately 3.5 sq-km

the area was acquired and examined (Figure 3); captured in 1973, these images show the area prior to much modern agricultural and urban development (Hammer *et al.* 2022). A rapid ground verification survey was also carried out, photographing the main features of each site and recording the presence of any associated pottery, and historical texts were consulted.

On the western end of the 'wall', a fortress with three square defences is likely to be al-'Udhayb (Figure 3). The innermost structure is approximately 30×30 m with round corner towers. The surrounding wall is 90×90 m, and the outer earthen defences are almost 160m wide and 10m thick. A smaller structure (25×18 m) and more ephemeral building remains are visible on the opposite bank of a wadi.

The eastern 6km of the 'wall' has largely been damaged by modern agriculture, but the entire 10km length is visible on the KH9 imagery. The earth 'walls' are 5–10m wide and set 40–50m apart, narrowing to less than 20m at the western end. Where they terminate, the western line is picked up by an artificial water channel which runs to within

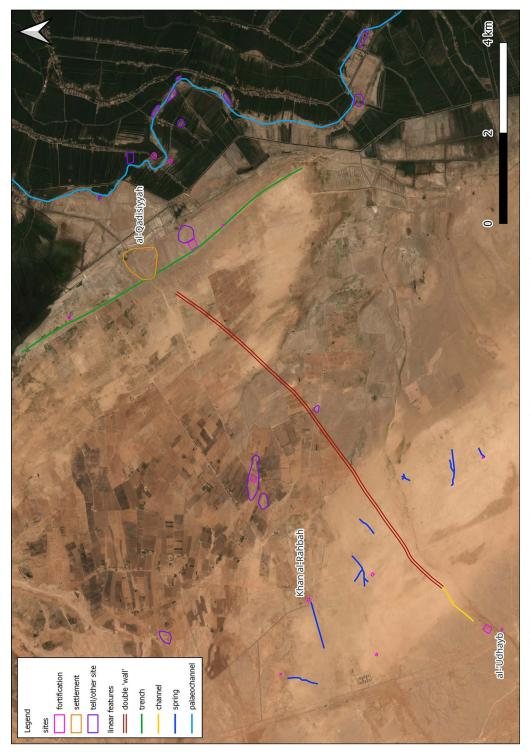


Figure 2. Features recorded during the survey (Sentinel-2 imagery courtesy of the European Space Agency, figure by W.M Deadman).




Figure 3. 1973 KH9 imagery of the main features discovered (courtesy of the United States Geological Survey, figure by W.M Deadman).

350m of al-'Udhayb. The eastern end appears to terminate at a small wadi channel, less than 1km from a large settlement almost immediately south of Ain al-Hasan that is tentatively identified as al-Qadisiyyah (Figure 3). Abandoned field systems lie on both sides of the 'wall'.

The wall enclosing al-Qadisiyyah is intersected by the remains of a large trench that runs parallel to the edge of the floodplain for over 8km, with the settlement located centrally. The trench is over 10m wide with a spoil rampart on the north-eastern side. Clear, albeit eroded, stretches survive today (Figure 4). The remains of two 30 × 30m watchtowers can be observed along the trench, each lying between al-Qadisiyyah and either terminus.

A large square fortification lies on the eastern side of the trench, equidistant between al-Qadisiyyah and the southern watchtower. This probable fortress is approximately 180×180 m, with long rectilinear block features and a 50×40 m structure visible inside. This

© The Author(s), 2024. Published by Cambridge University Press on behalf of Antiquity Publications Ltd



Figure 4. View looking north along the trench and rampart (photograph by J. Jotheri).

and the al-'Udhayb fortress are morphologically comparable to Sasanian forts from other frontiers (Lawrence & Wilkinson 2017). More ephemeral rectilinear features on a different alignment survive to the east.

The ground survey observed pottery consistent with a Sasanian/Early Islamic assemblage at each of these sites, but further archaeological investigation is needed to confirm their date.

Locating the battlefield

The agreement between textual references to the locations of al-Qadisiyyah and al-'Ubaydh and the archaeological evidence aerial images is remarkable (Table 1). The historical data may also locate the battlefield; Al-Tabari records that the Sasanian and Arab battlelines were drawn respectively on the bank of a river/stream and "at the wall of Qudays, with the moat/canal behind" (Friedmann 1992: 89). 'Qudays' was probably a fortress (Lewental 2011: 138–40), from which the Arab general commanded his forces (Friedmann 1992: 27) and for which the square fortification on the eastern side of the trench, or even al-Qadisiyyah, is an excellent candidate. Either places the battlefield between the trench and the palaeochannel (Figure 5).

Components of a potential Sasanian frontier fortification system have previously been identified in this area, which may include the Khandaq Shapur/Nahr al-Alqamy and a string of forts/waystations, stretching along the desert frontier (Howard-Johnstone 2012; Lawrence & Wilkinson 2017; Morley 2017: 273; de Gruchy *et al.* 2021). Detailed field survey of al-Qadisiyyah and al-'Udhayb, and wider remote sensing and geospatial analysis, are planned to further investigate this historic Sasanian/Islamic landscape.

© The Author(s), 2024. Published by Cambridge University Press on behalf of Antiquity Publications Ltd

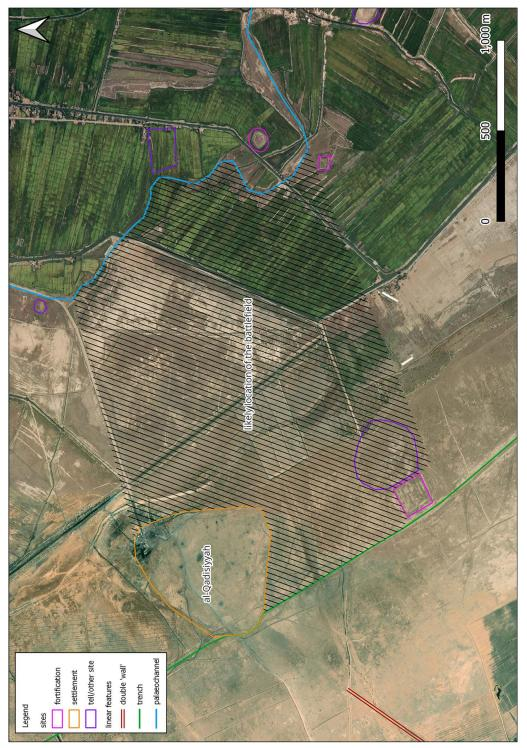


Figure 5. Probable location of the battle of al-Qadisiyyah (Bing imagery © 2024 Microsoft, figure by W.M Deadman).

Acknowledgements

Thanks to Ahmed Shubber and Yaser Hamood Hwaat (State Board for Antiquities and Heritage) for their assistance and collaboration, and to Dan Lawrence and Graham Philip for their helpful comments.

Funding statement

EAMENA is funded by the Arcadia Fund.

References

- AL-RASHID, S.A. 1977. A critical study of the pilgrim road between Kufa and Mecca (Darb Zubaydah) with the aid of fieldwork. Unpublished PhD dissertation, University of Leeds.
- DE GOEJE, M.J. 1889. Kitâb al-masâlik wa'l-mamâlik (Liber viarum et regnorum), auctore Abu 'l-Kasim Obaidallah ibn Abdallah ibn Khordâdhbeh; et excerpta e Kitâb al-kharâdj, auctore Kodâma ibn Dja' far. Leiden: Brill (in Arabic).
- 1892. Kitâb al-a lâk an-naftsa VII auctore Abû Alî Ahmed ibn Omar Ibn Rosteh et Kitâb al-boldân auctore Ahmed ibn abî Jakûb ibn Wâdhih al-Kâtib al-Jakûbî. Leiden: Brill (in Arabic).
- DE GRUCHY, M. et al. 2021. The Khandaq Shapur: defense, irrigation, boundary, frontier. Land 10. https://doi.org/10.3390/land10101017
- FRIEDMANN, Y. 1992. The history of al-Tabari, volume 12. Albany: State University of New York Press.
- Hammer, E., M. FITZPATRICK & J. UR. 2022. Succeeding CORONA: declassified HEXAGON intelligence imagery for archaeological and historical research. *Antiquity* 96: 679–95. https://doi.org/10.15184/aqy.2022.22
- HOWARD-JOHNSTONE, J. 2012. The late Sasanian army, in T. Bernheimer & A. Silverstein (ed.) *Late*

- Antiquity: eastern perspectives: 87–127. Cambridge: Gibb Memorial Trust.
- LAWRENCE, D. & T.J. WILKINSON. 2017. The northern and western borderlands of the Sasanian Empire: contextualising the Roman/Byzantine and Sasanian frontier, in E. Sauer (ed.) Sasanian Persia: between Rome and the steppes of Eurasia: 99–125. Edinburgh: Edinburgh University Press.
- Lewental, D.G. 2011. Qadisiyyah, then and now: a case study of history and memory, religion, and nationalism in Middle Eastern discourse.

 Unpublished PhD dissertation, Brandeis
 University.
- MACKINTOSH-SMITH, T. 2012. *The travels of Ibn Battutah*. London: Folio Society.
- MORLEY, C. 2017. The Arabian frontier: a keystone of the Sasanian Empire, in E. Sauer (ed.) Sasanian Persia: between Rome and the steppes of Eurasia: 268–83. Edinburgh: Edinburgh University Press.
- Petersen, A. 1994. The archaeology of the Syrian and Iraqi Hajj routes. *World Archaeology* 26: 47–56.
 - https://doi.org/10.1080/00438243.1994. 9980260
- Yusuf, S.M. 1945. The battle of al-Qadisiyya. *Islamic Culture* 19: 1–28.